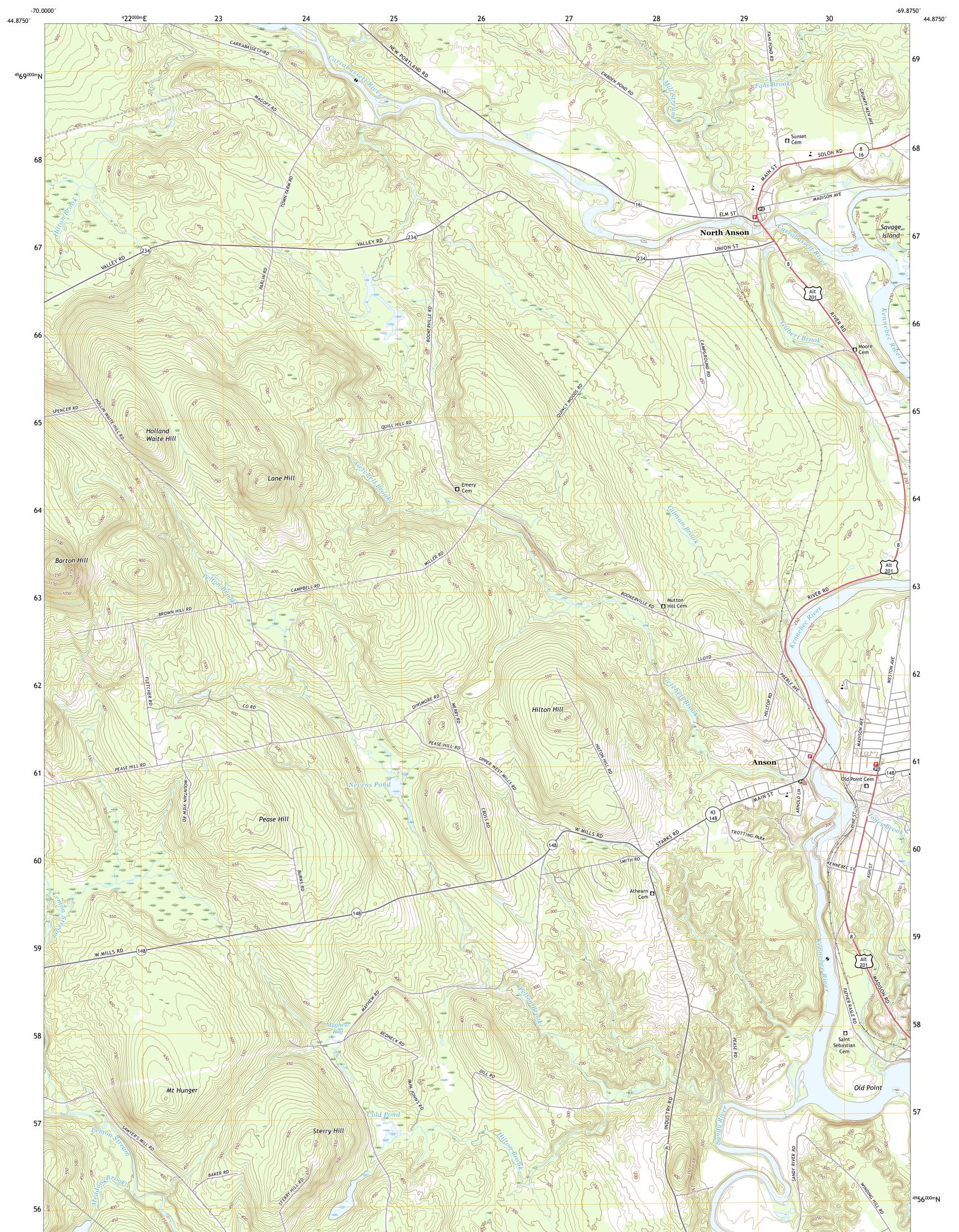


## U.S. DEPARTMENT OF THE INTERIOR U.S. GEOLOGICAL SURVEY




MADISON WEST QUADRANGLE MAINE - SOMERSET COUNTY 7.5-MINUTE SERIES





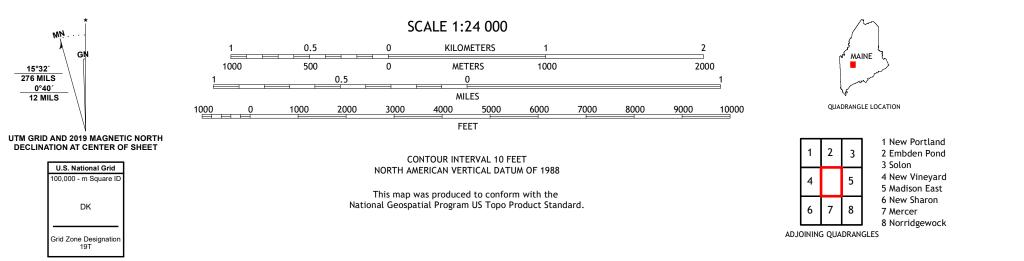
**Produced by the United States Geological Survey** North American Datum of 1983 (NAD83) World Geodetic System of 1984 (WGS84). Projection and 1 000-meter grid:Universal Transverse Mercator, Zone 19T This map is not a legal document. Boundaries may be generalized for this map scale. Private lands within government reservations may not be shown. Obtain permission before entering private lands.



MN.

15°32′ 276 MILS

0°40′ 12 MILS



ROAD CLASSIFICATION Local Connector \_\_\_\_ Expressway Local Road Secondary Hwy 🗕 \_\_\_\_\_ Ramp 4WD US Route State Route Interstate Route

MADISON WEST, ME

2021

