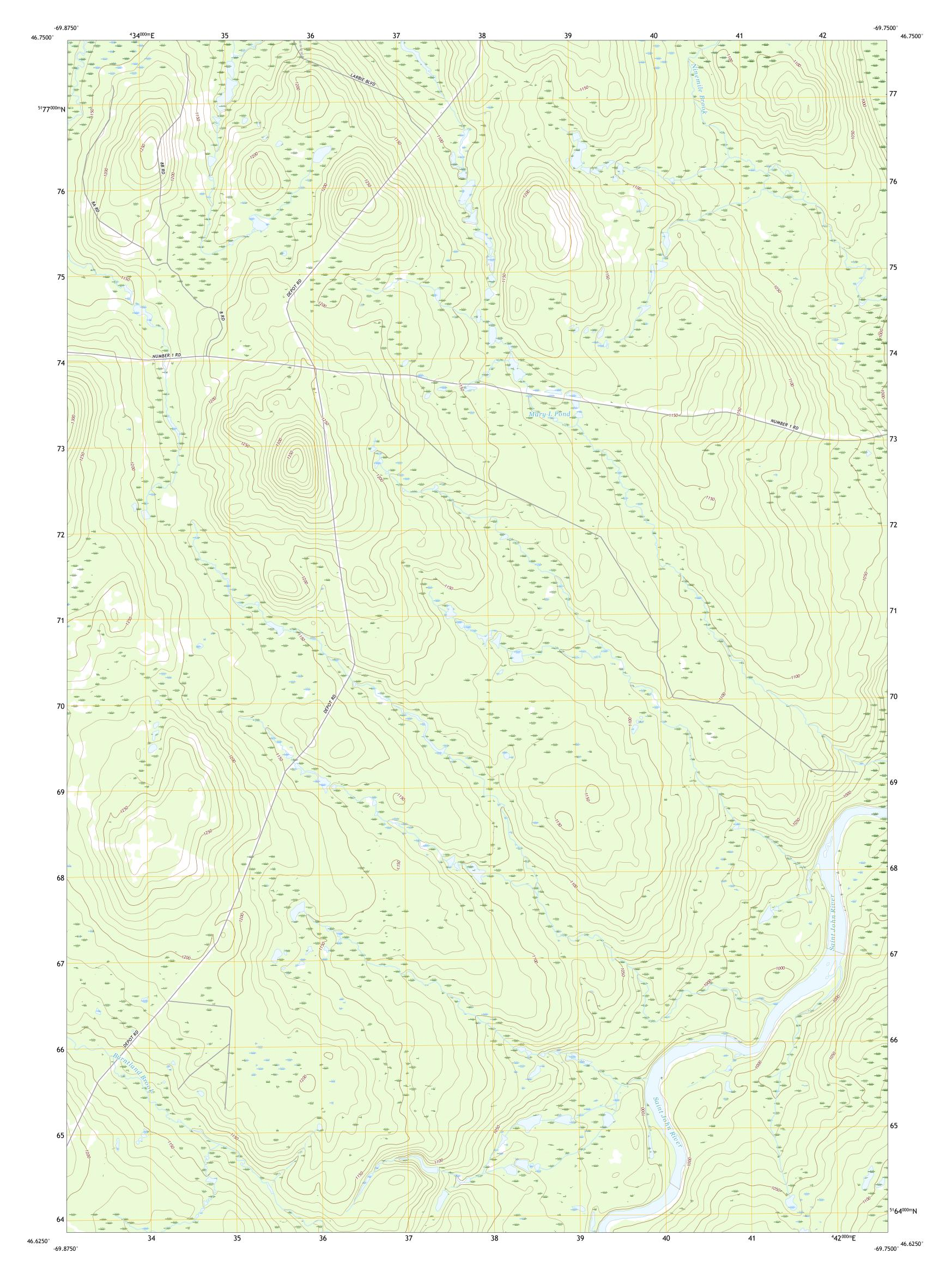

Science for a changing world U.S. DEPARTMENT OF THE INTERIOR U.S. GEOLOGICAL SURVEY



MARY L POND QUADRANGLE MAINE - AROOSTOOK COUNTY 7.5-MINUTE SERIES




Produced by the United States Geological Survey North American Datum of 1983 (NAD83) World Geodetic System of 1984 (WGS84). Projection and 1 000-meter grid:Universal Transverse Mercator, Zone 19T This map is not a legal document. Boundaries may be generalized for this map scale. Private lands within government reservations may not be shown. Obtain permission before entering private lands.

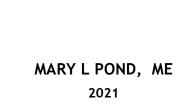


MN .

16°9´ 287 MILS 0°35´ 10 MILS







NSN. 76430163724K27915 NGA REF NO. USGSX24K27915