


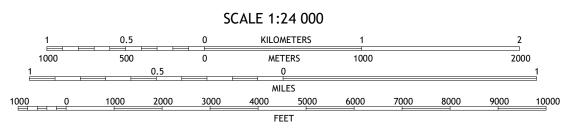
Imagery..... Roads...... Names..... Wetlands.... ..FWS National Wetlands Inventory 1984 - 1986



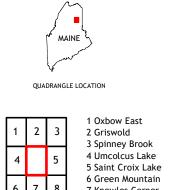
U.S. National Grid 100,000 - m Square ID

EM

Grid Zone Designation



CONTOUR INTERVAL 20 FEET NORTH AMERICAN VERTICAL DATUM OF 1988 This map was produced to conform with the National Geospatial Program US Topo Product Standard.



ADJOINING QUADRANGLES

7 Knowles Corner 8 Smyrna Mills

