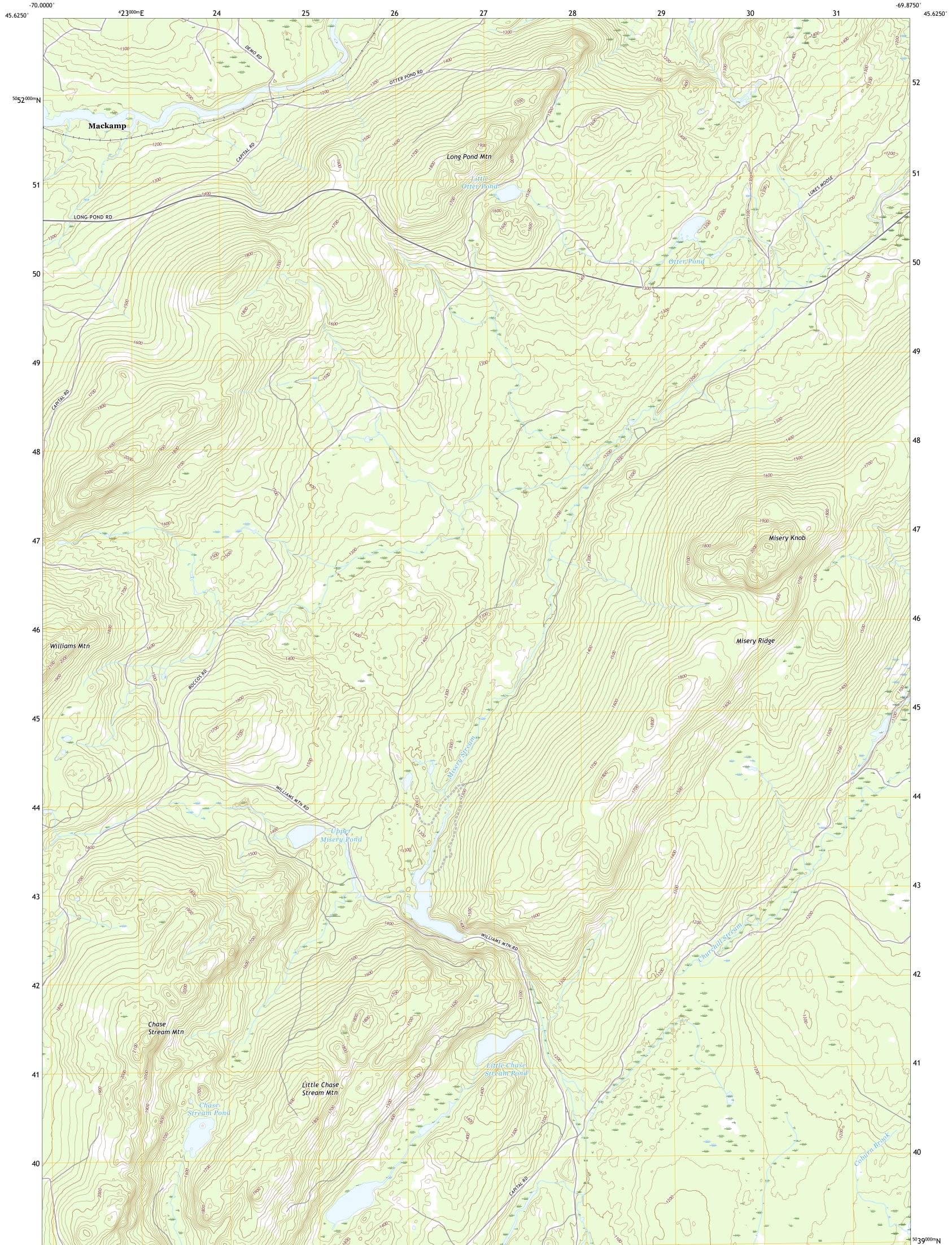





MISERY KNOB QUADRANGLE MAINE - SOMERSET COUNTY 7.5-MINUTE SERIES





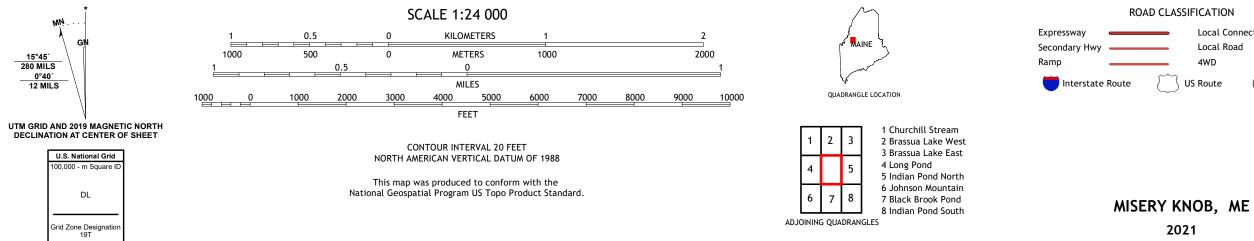
Produced by the United States Geological Survey North American Datum of 1983 (NAD83) World Geodetic System of 1984 (WGS84). Projection and 1 000-meter grid:Universal Transverse Mercator, Zone 19T This map is not a legal document. Boundaries may be generalized for this map scale. Private lands within government reservations may not be shown. Obtain permission before entering private lands.



MN .

15°45′ 280 MILS

0°40′ 12 MILS





2021

NSN. 7643016370302 NGA REF NO. USGSX24K29616