
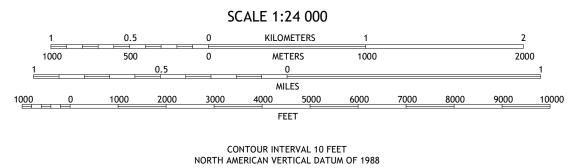


Wetlands Inventory 1984

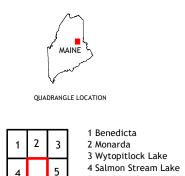
Wetlands....



Grid Zone Designation 19T



This map was produced to conform with the National Geospatial Program US Topo Product Standard.



ADJOINING QUADRANGLES

5 Reed Pond

8 Kingman

6 Mattaseunk Lake 7 Mattawamkeag

