


Wetlands...

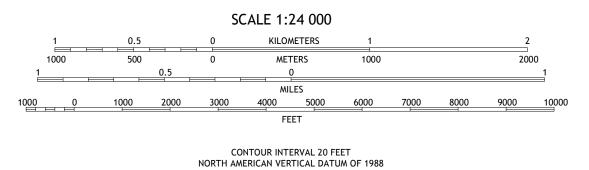
..FWS National Wetlands Inventory 1984 - 1986



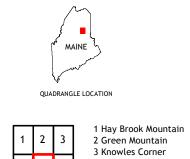
EM

EL

Grid Zone Designation



This map was produced to conform with the National Geospatial Program US Topo Product Standard, 2011. A metadata file associated with this product is draft version 0.6.18



ADJOINING QUADRANGLES

4 Shin Pond 5 Island Falls

8 Crystal

6 Lookout Mountain 7 Patten

