


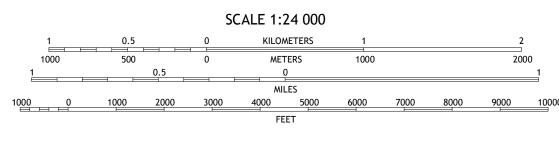
Wetlands....

..FWS National Wetlands Inventory 1991 - 2003



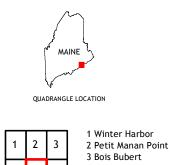
EK

Grid Zone Designatio 19T



CONTOUR INTERVAL 5 FEET
NORTH AMERICAN VERTICAL DATUM OF 1988

This map was produced to conform with the
National Geospatial Program US Topo Product Standard, 2011.
A metadata file associated with this product is draft version 0.6.18



ADJOINING QUADRANGLES

4 Schoodic Head 5 Bois Bubert OE S



