


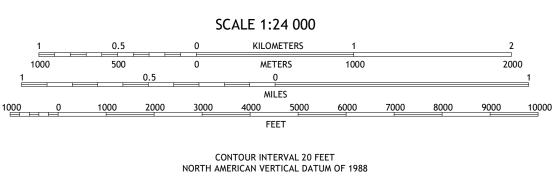
...FWS National Wetlands Inventory 1985 - 1986



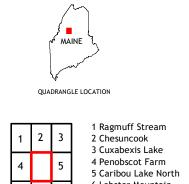
U.S. National Grid 100,000 - m Square ID

DL

Grid Zone Designation



This map was produced to conform with the National Geospatial Program US Topo Product Standard.



ADJOINING QUADRANGLES

6 Lobster Mountain

7 Big Spencer Mountain 8 Caribou Lake South



ROAD CLASSIFICATION