
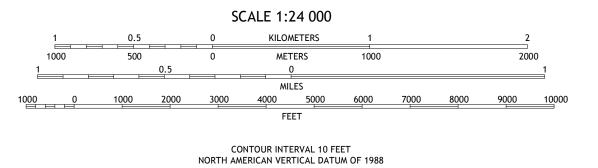


..FWS National Wetlands Inventory 1984 - 1985

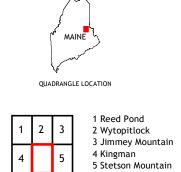
Wetlands...



Grid Zone Designation



This map was produced to conform with the National Geospatial Program US Topo Product Standard, 2011. A metadata file associated with this product is draft version 0.6.18



ADJOINING QUADRANGLES

6 Springfield 7 Bowers Mountain 8 Dill Hill

