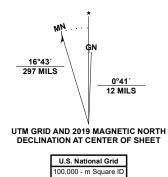


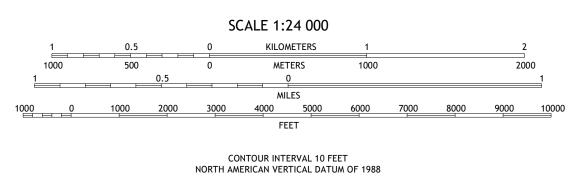
..FWS National Wetlands Inventory 1984 - 1985

Wetlands....

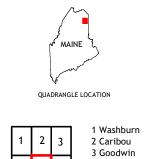


EM

Grid Zone Designation



This map was produced to conform with the National Geospatial Program US Topo Product Standard.



ADJOINING QUADRANGLES

4 Mapleton 5 Easton

7 Echo Lake 8 Westfield

6 Scopan Lake East



