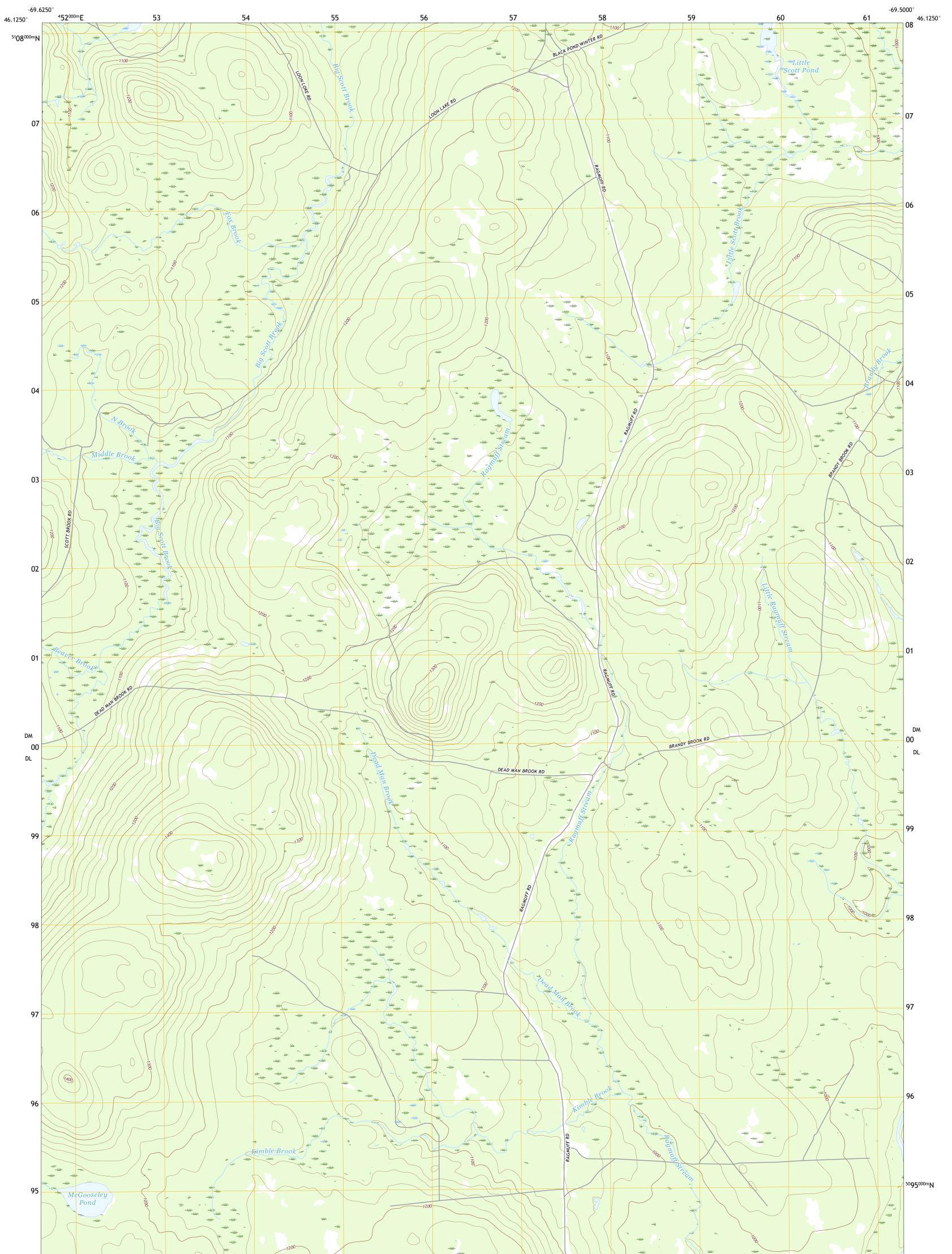



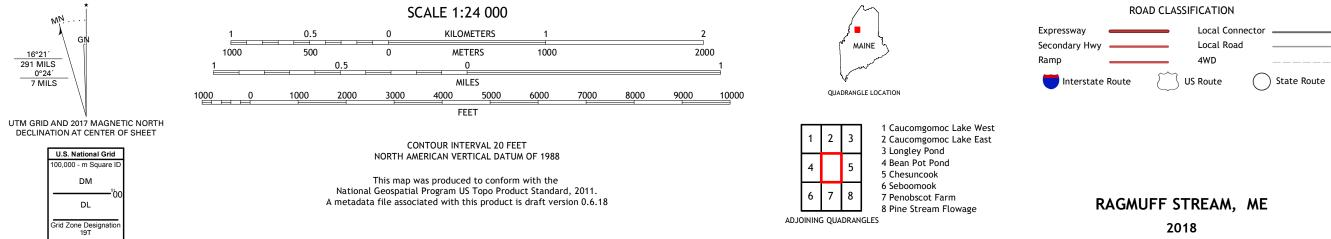
RAGMUFF STREAM QUADRANGLE MAINE - PISCATAQUIS COUNTY 7.5-MINUTE SERIES





Produced by the United States Geological Survey North American Datum of 1983 (NAD83) World Geodetic System of 1984 (WGS84). Projection and 1 000-meter grid:Universal Transverse Mercator, Zone 19T This map is not a legal document. Boundaries may be generalized for this map scale. Private lands within government reservations may not be shown. Obtain permission before entering private lands.

Imagery......NAIP, September 2015 - November 2015 Roads......GNIS, Not Available Hydrography.....GNIS, Not Available Hydrography.....National Hydrography Dataset, 2006 - 2018 Contours......National Elevation Dataset, 2008 Boundaries.....Multiple sources; see metadata file 2014 - 2016 Wetlands.....FWS National Wetlands Inventory 1986



NSN. 7643016370423 NGA REF NO. USGSX24K36906