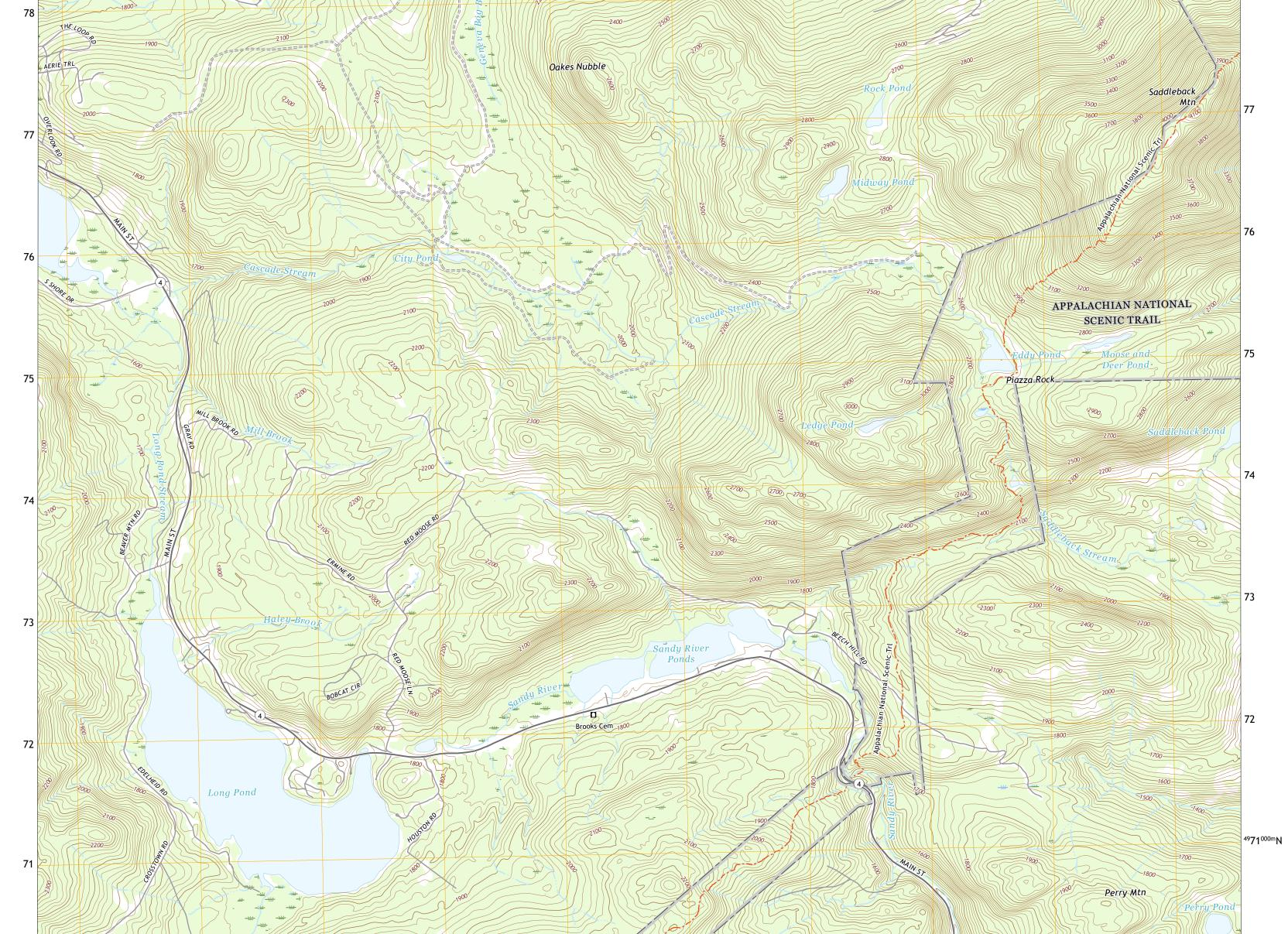


SADDLEBACK MOUNTAIN RD

MAGALLOWAY LOOP


SADDLEBACK MOUNTAIN QUADRANGLE MAINE - FRANKLIN COUNTY

78





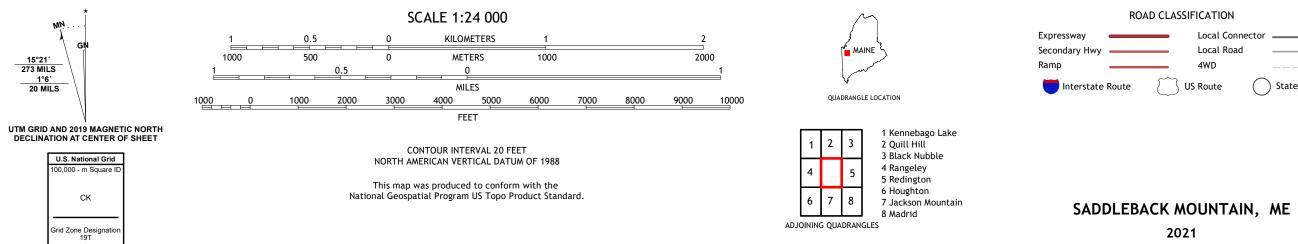
Produced by the United States Geological Survey North American Datum of 1983 (NAD83) World Geodetic System of 1984 (WGS84). Projection and 1 000-meter grid:Universal Transverse Mercator, Zone 19T This map is not a legal document. Boundaries may be generalized for this map scale. Private lands within government reservations may not be shown. Obtain permission before entering private lands.



MN

15°21′ 273 MILS

1°6′ 20 MILS





2021

