

North American Datum of 1983 (NAD83) World Geodetic System of 1984 (WGS84). Projection and

1 000-meter grid:Universal Transverse Mercator, Zone 19T

This map is not a legal document. Boundaries may be

entering private lands.

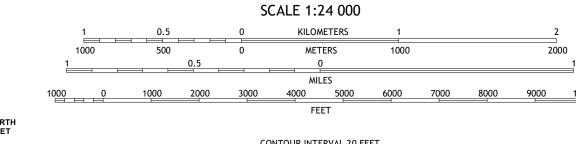
Hydrography.....

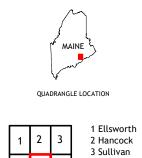
Imagery.... Roads.....

Names.....

Boundaries...

Wetlands...






ADJOINING QUADRANGLES

4 Newbury Neck 5 Bar Harbor

6 Bartlett Island

7 Southwest Harbor 8 Seal Harbor





Grid Zone Designati 19T

CONTOUR INTERVAL 20 FEET NORTH AMERICAN VERTICAL DATUM OF 1988 This map was produced to conform with the National Geospatial Program US Topo Product Standard.