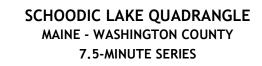
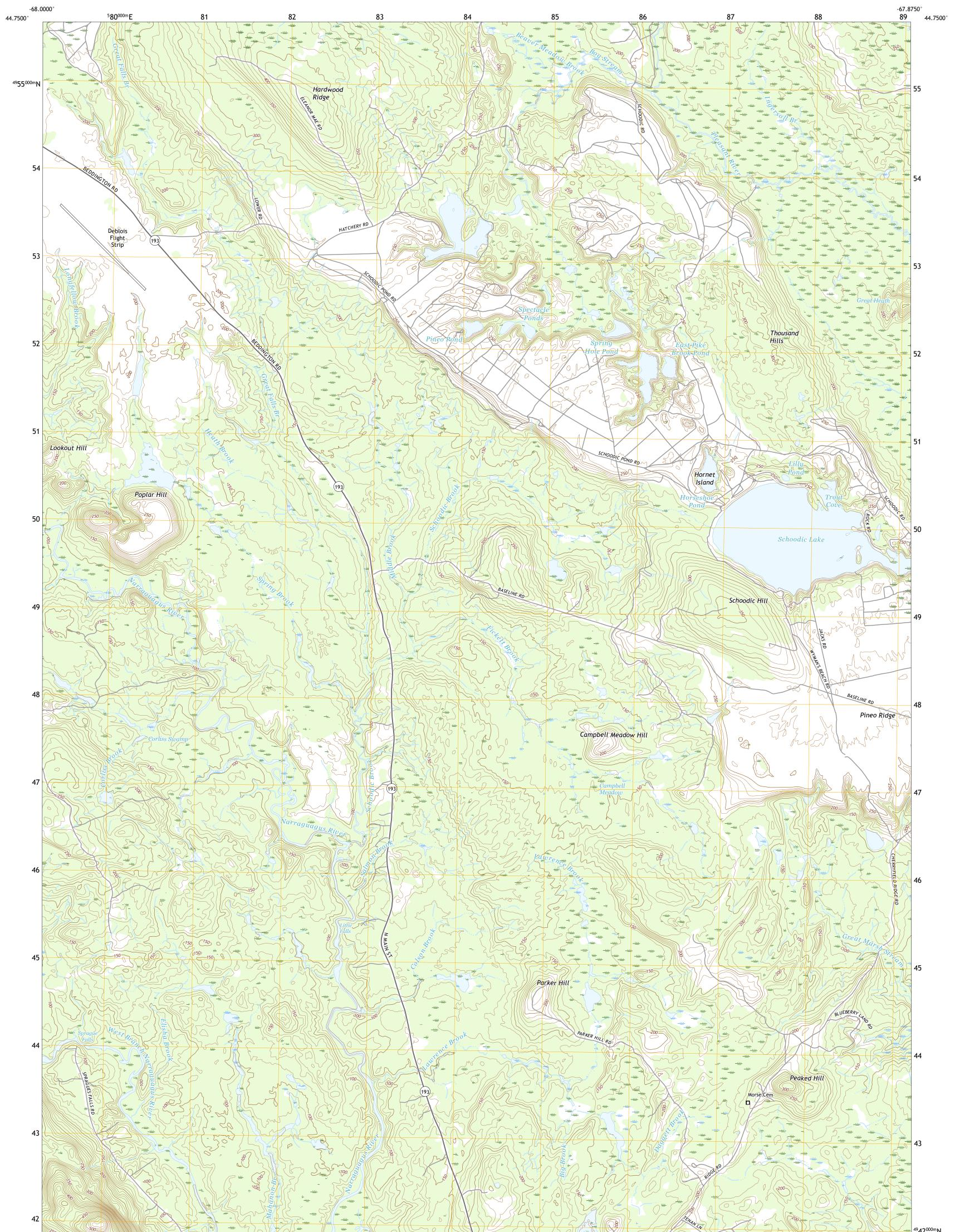


U.S. DEPARTMENT OF THE INTERIOR U.S. GEOLOGICAL SURVEY







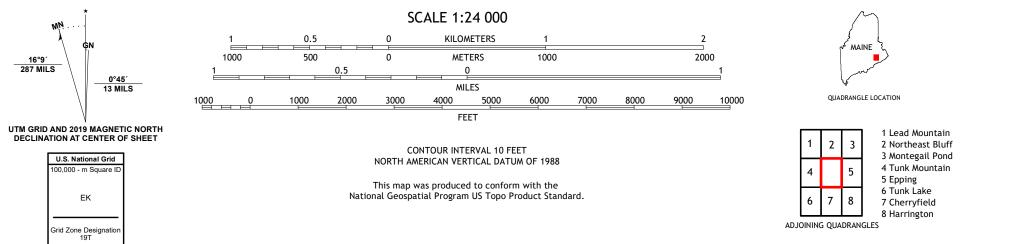


Produced by the United States Geological Survey North American Datum of 1983 (NAD83) World Geodetic System of 1984 (WGS84). Projection and 1 000-meter grid:Universal Transverse Mercator, Zone 19T This map is not a legal document. Boundaries may be generalized for this map scale. Private lands within government reservations may not be shown. Obtain permission before entering private lands.

.....NAIP, July 2018 U.S. Census Bureau, 2017GNIS, 1980 - 2018National Hydrography Dataset, 1899 - 2019National Elevation Dataset, 2019Multiple sources; see metadata file 2018 - 2019 lmagery..... Roads..... Names..... Hydrography..... Contours.....Boundaries.....Mu ..FWS National Wetlands Inventory 1983 - 2003 Wetlands....

MN

16°9´ 287 MILS





SCHOODIC LAKE, ME 2021

