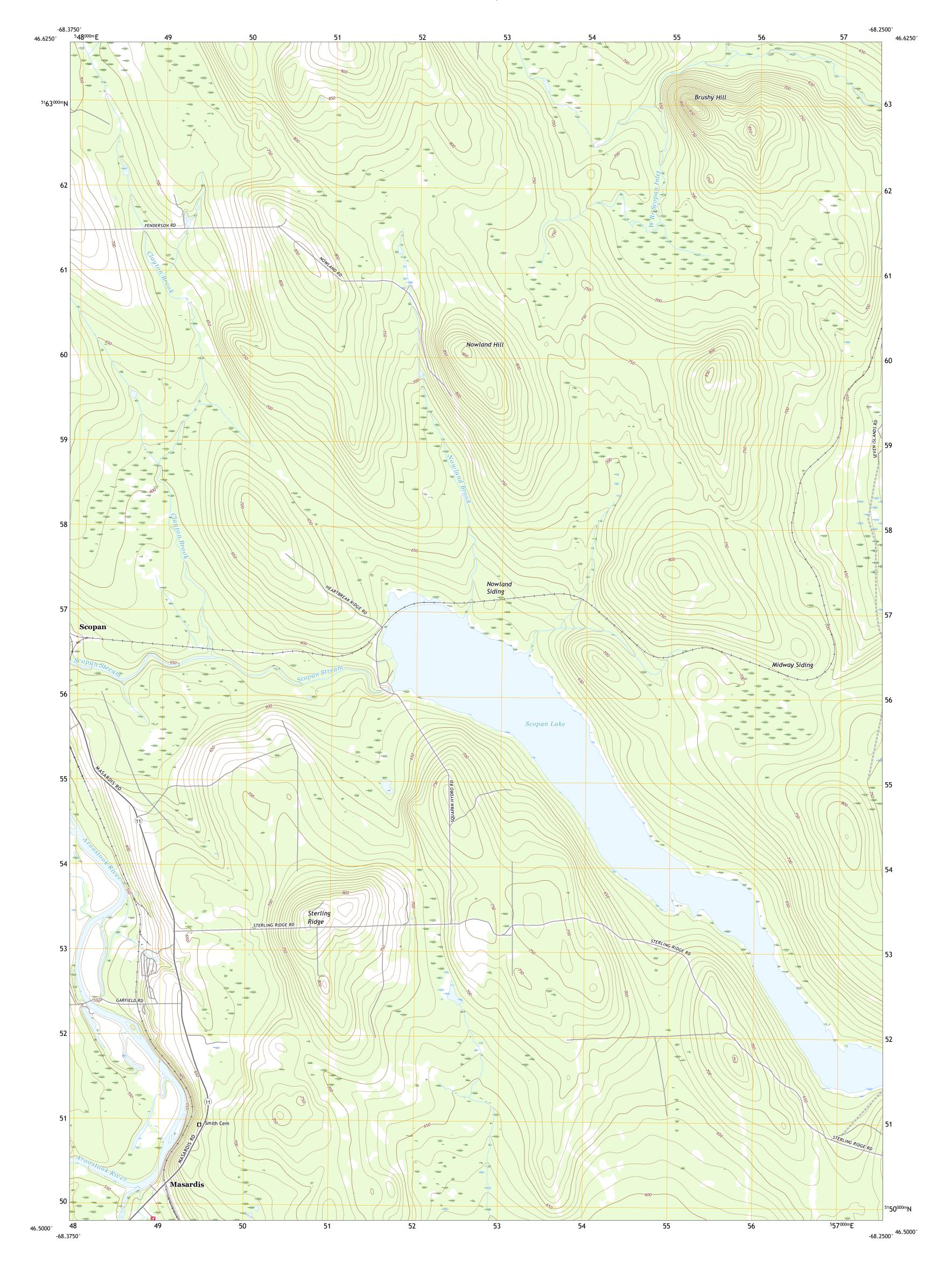

Science for a changing world U.S. DEPARTMENT OF THE INTERIOR U.S. GEOLOGICAL SURVEY

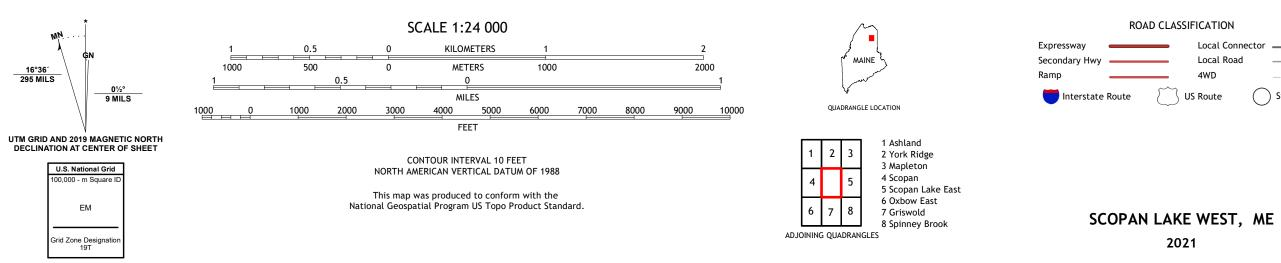
The National Map US Topo

SCOPAN LAKE WEST QUADRANGLE MAINE - AROOSTOOK COUNTY 7.5-MINUTE SERIES



Produced by the United States Geological Survey North American Datum of 1983 (NAD83) World Geodetic System of 1984 (WGS84). Projection and 1 000-meter grid:Universal Transverse Mercator, Zone 19T This map is not a legal document. Boundaries may be generalized for this map scale. Private lands within government reservations may not be shown. Obtain permission before entering private lands.





NSN. 7643016370470 NGA REF NO. US GS X 24 K 4 2 7 5 1

Local Connector

State Route

Local Road

4WD

2021