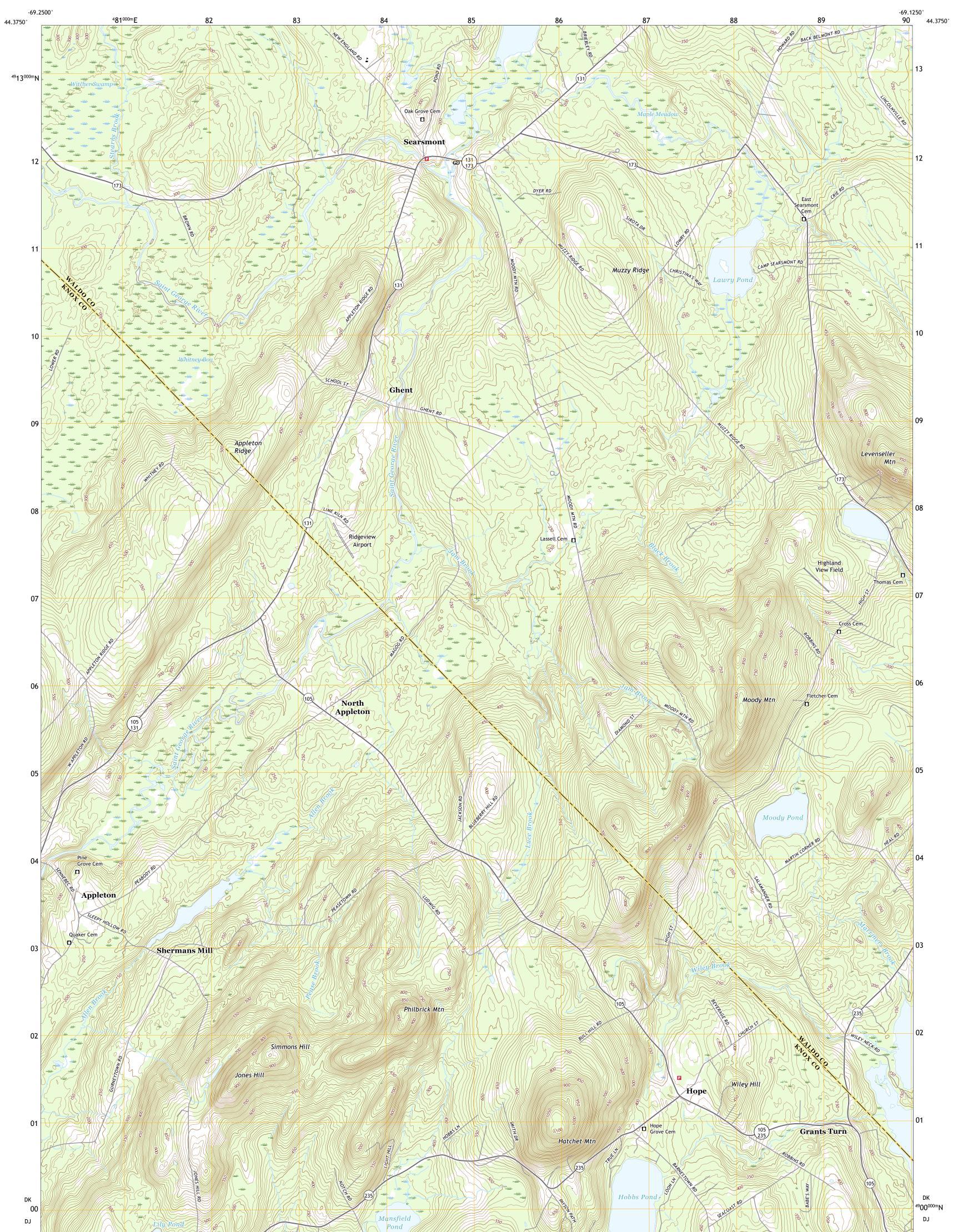



## The National Map US Topo

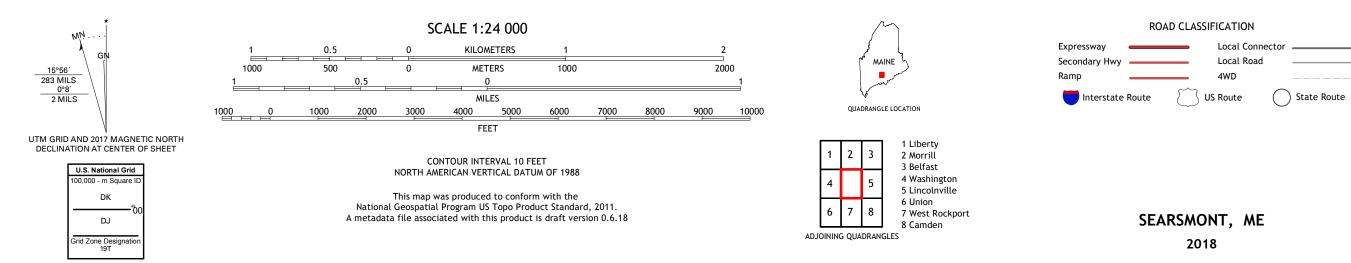
SEARSMONT QUADRANGLE MAINE 7.5-MINUTE SERIES





Produced by the United States Geological Survey North American Datum of 1983 (NAD83) World Geodetic System of 1984 (WGS84). Projection and 1 000-meter grid:Universal Transverse Mercator, Zone 19T This map is not a legal document. Boundaries may be generalized for this map scale. Private lands within government reservations may not be shown. Obtain permission before entering private lands.

Imagery......NAIP, July 2015 - November 2015Roads......U.S.Eureau, 2017Names......GNIS, 1980 - 2016Hydrography.....National Hydrography Dataset, 2003 - 2016Contours.....National Elevation Dataset, 2004 - 2011Boundaries.....Multiple sources; see metadata file 2014 - 2016Wetlands......FWSNational WetlandsInventory1984 - 2011



## NSN. 7 6 4 3 0 1 6 3 7 0 4 7 1 NGA REF NO. US GSX 2 4 K 4 0 3 9 3