


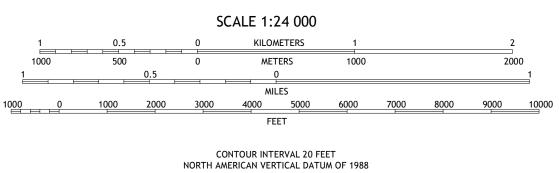


..FWS National Wetlands Inventory 1985 - 1986

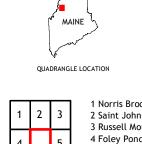


DL

Grid Zone Designation



This map was produced to conform with the National Geospatial Program US Topo Product Standard, 2011. A metadata file associated with this product is draft version 0.6.18



ROAD CLASSIFICATION

US Route

Secondary Hwy

Interstate Route

Local Road

State Route

4WD