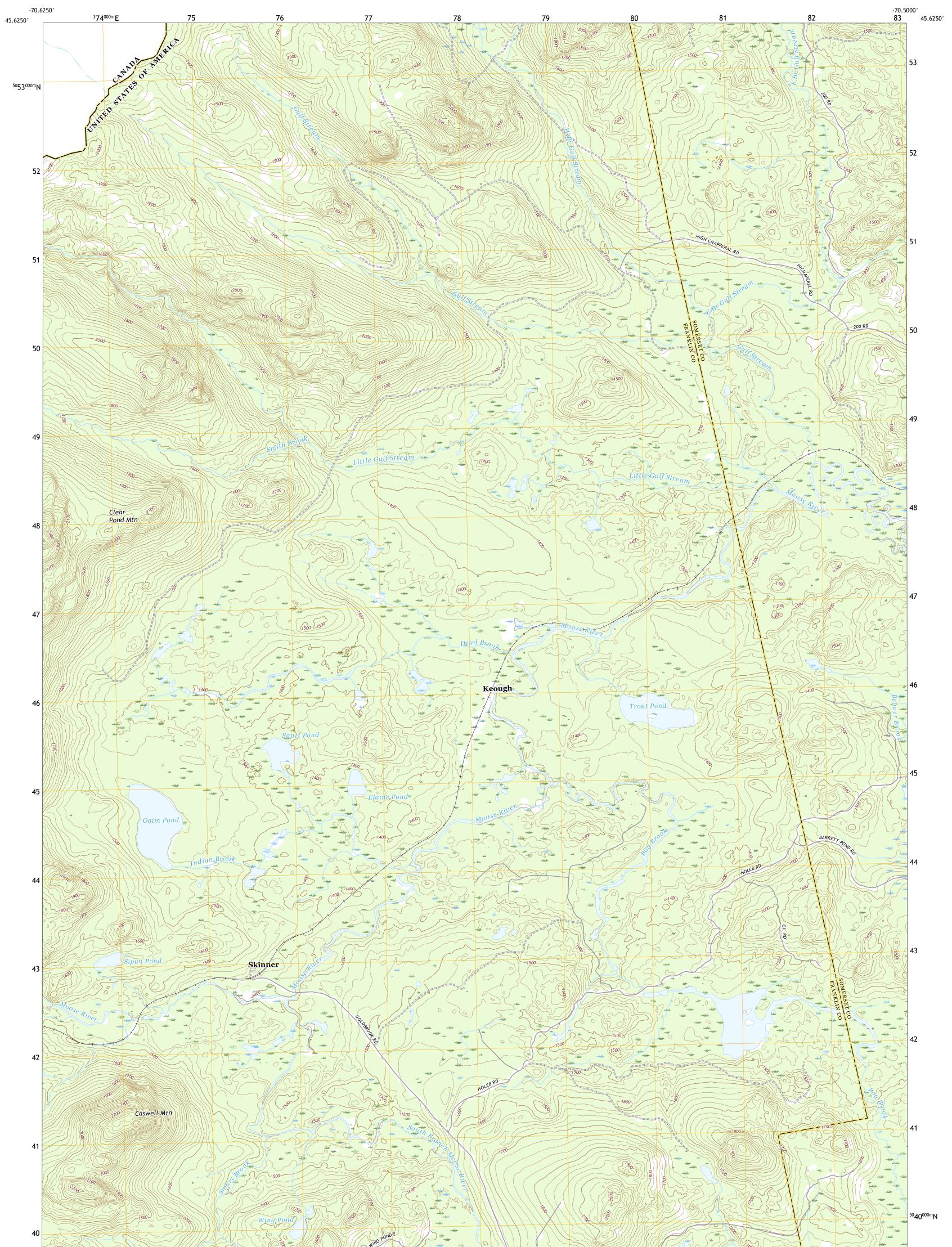




SKINNER QUADRANGLE MAINE 7.5-MINUTE SERIES





Produced by the United States Geological Survey North American Datum of 1983 (NAD83) World Geodetic System of 1984 (WGS84). Projection and 1 000-meter grid:Universal Transverse Mercator, Zone 19T This map is not a legal document. Boundaries may be generalized for this map scale. Private lands within government reservations may not be shown. Obtain permission before entering private lands.

MN


U.S. National Grid 100,000 - m Square ID

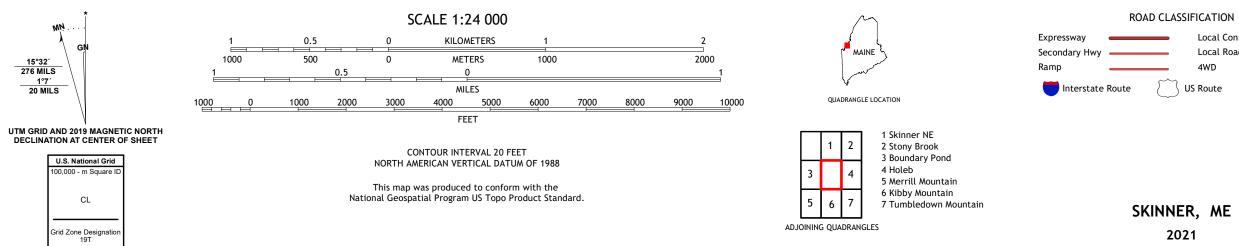
CL

Grid Zone Designatio 19T

15°32′ 276 MILS

1°7´ 20 MILS





ROAD CLASSIFICATION Local Connector Local Road ____ 4WD US Route State Route

