


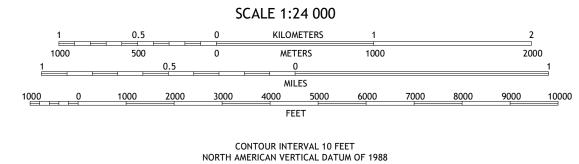
Wetlands....

..FWS National Wetlands Inventory 1986 - 2004

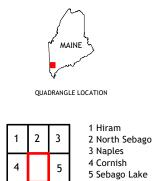


CJ

Grid Zone Designation



This map was produced to conform with the National Geospatial Program US Topo Product Standard.



ADJOINING QUADRANGLES

6 Limerick 7 Limington

8 Standish



