

North American Datum of 1983 (NAD83)

entering private lands.

Hydrography.....

Imagery... Roads.....

Names....

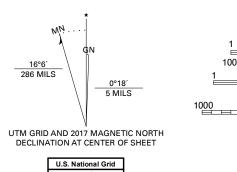
Boundaries...

Wetlands...

World Geodetic System of 1984 (WGS84). Projection and

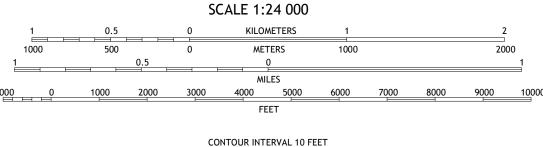
1 000-meter grid:Universal Transverse Mercator, Zone 19T

This map is not a legal document. Boundaries may be



EJ

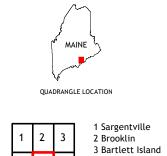
Grid Zone Designation



NORTH AMERICAN VERTICAL DATUM OF 1988

This map was produced to conform with the National Geospatial Program US Topo Product Standard, 2011.

A metadata file associated with this product is draft version 0.6.18



ADJOINING QUADRANGLES

4 Deer Isle 5 Swans Island

8 Johns Island



6 Isle Au Haut West 7 Isle Au Haut East STINSON NECK, ME 2018