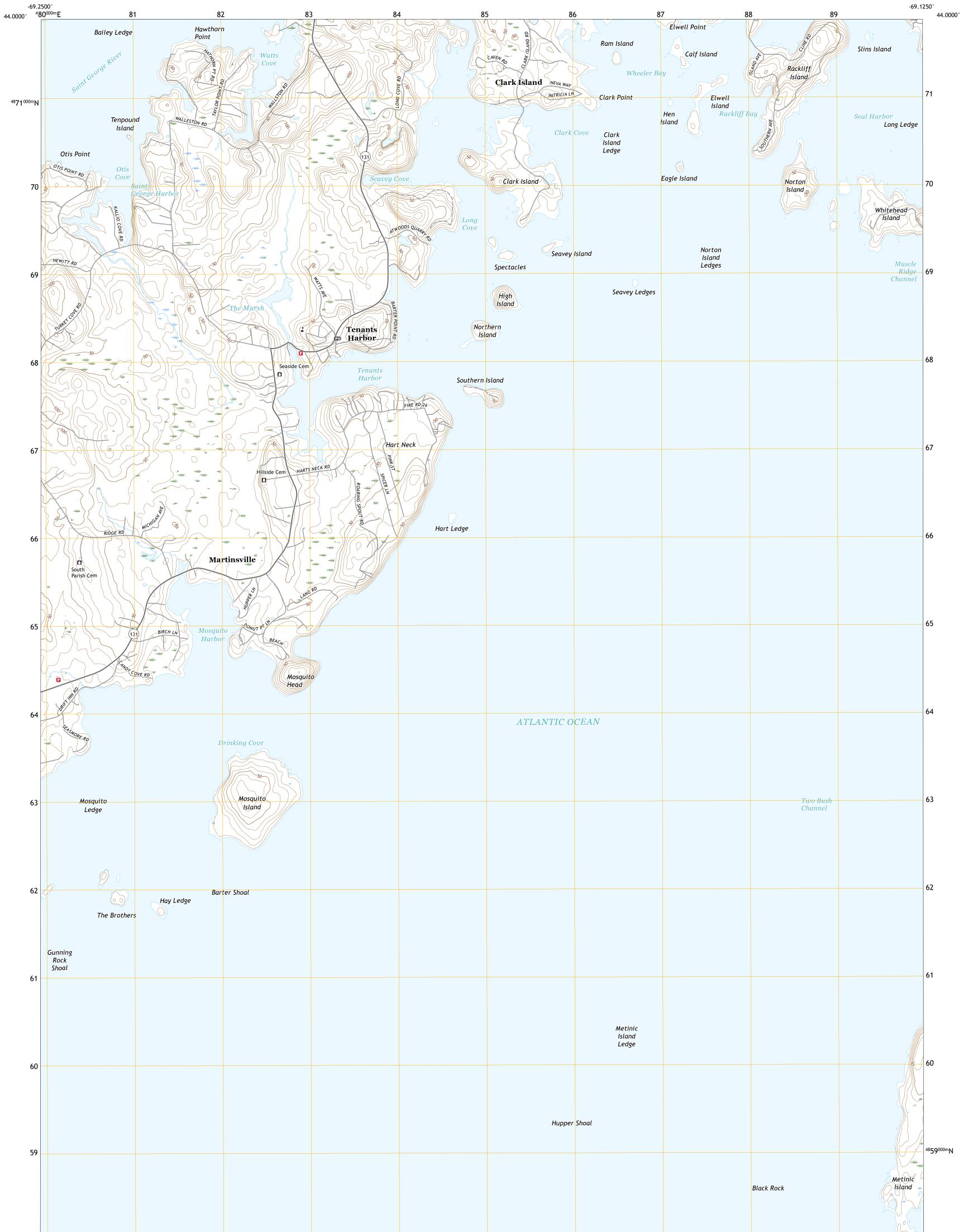





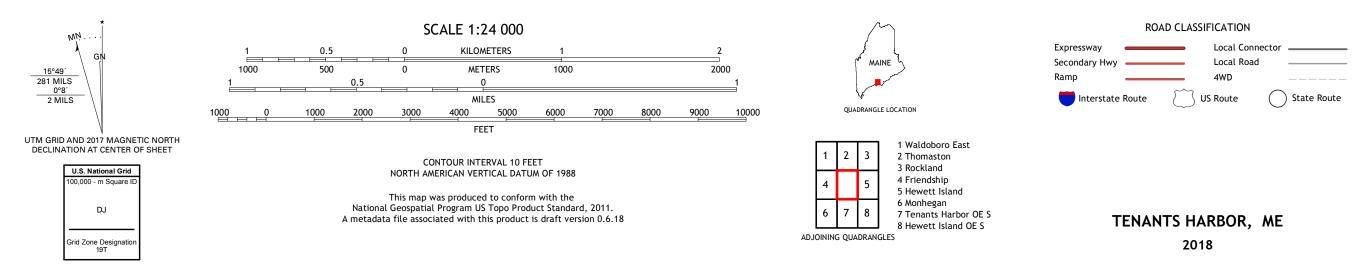
TENANTS HARBOR QUADRANGLE MAINE - KNOX COUNTY 7.5-MINUTE SERIES





Produced by the United States Geological Survey North American Datum of 1983 (NAD83) World Geodetic System of 1984 (WGS84). Projection and 1 000-meter grid:Universal Transverse Mercator, Zone 19T This map is not a legal document. Boundaries may be generalized for this map scale. Private lands within government reservations may not be shown. Obtain permission before entering private lands.

Imagery......NAIP, July 2015 - November 2015Roads......U.S.CensusBureau,2017Names.....GNIS, 1980 - 2017GNIS, 1980 - 2017Hydrography.....National Hydrography Dataset,2003 - 2017Contours....National ElevationDataset,2011Boundaries.....Multiplesources;seemetadataWetlands.....FWSNationalWetlandsInventory2001 -2011



NGA REF NO. US GSX24 K44544