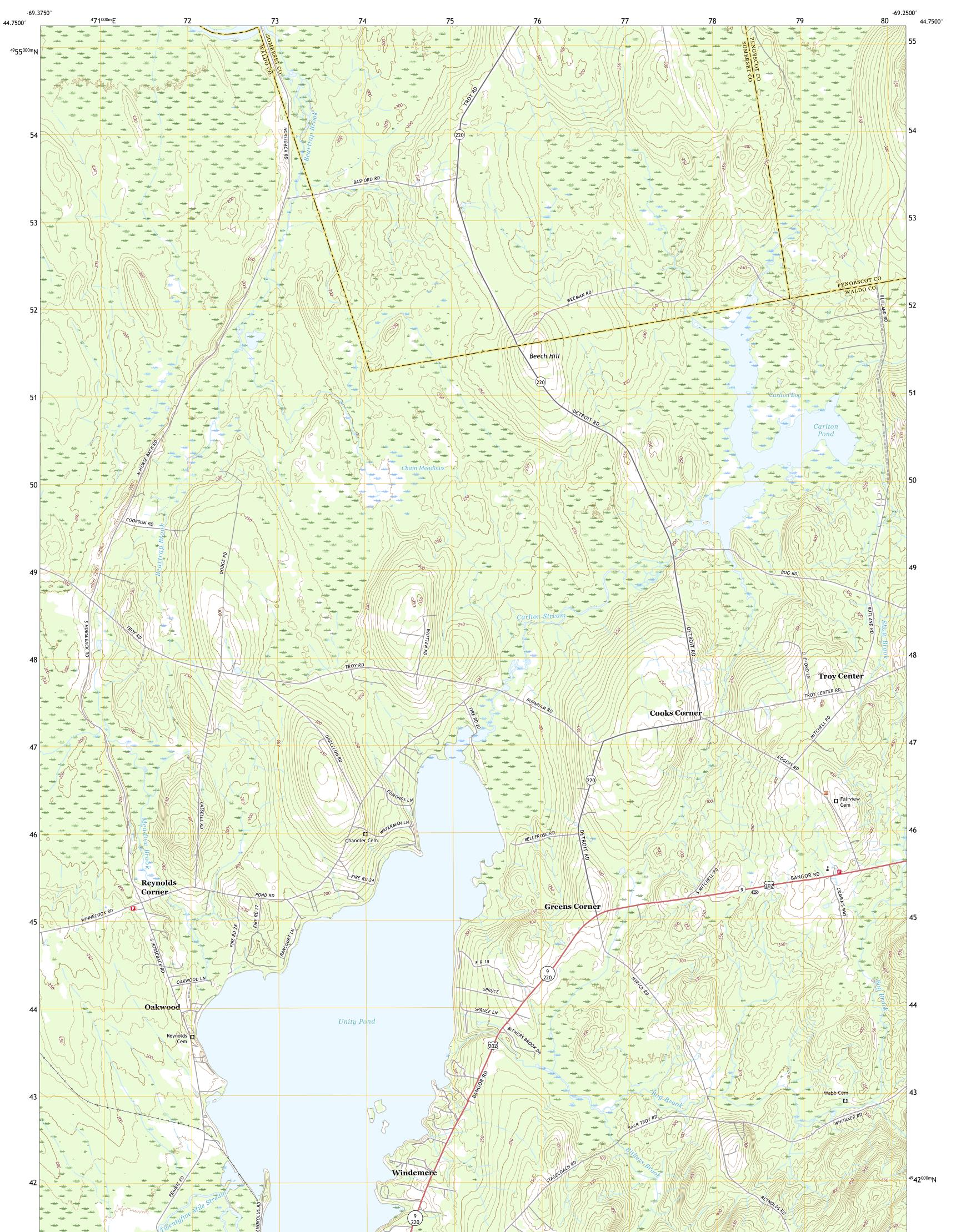


## U.S. DEPARTMENT OF THE INTERIOR U.S. GEOLOGICAL SURVEY




UNITY POND QUADRANGLE MAINE 7.5-MINUTE SERIES





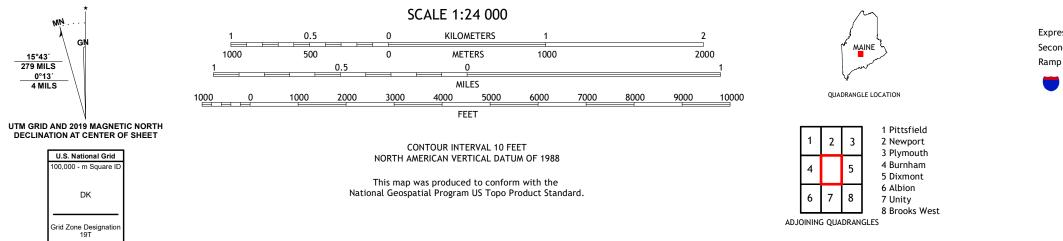
**Produced by the United States Geological Survey** North American Datum of 1983 (NAD83) World Geodetic System of 1984 (WGS84). Projection and 1 000-meter grid:Universal Transverse Mercator, Zone 19T This map is not a legal document. Boundaries may be generalized for this map scale. Private lands within government reservations may not be shown. Obtain permission before entering private lands.

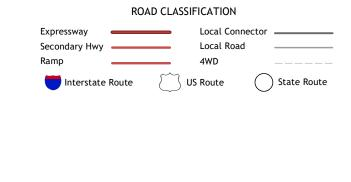


MN .

15°43′ 279 MILS

<u>0°13′</u> 4 MILS





UNITY POND, ME

2021

## NSN. 7643016370554