


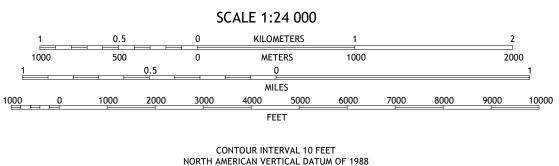
Wetlands...

..FWS National Wetlands Inventory 1991 - 2003



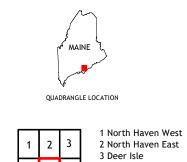
EJ

Grid Zone Designati 19T



This map was produced to conform with the

National Geospatial Program US Topo Product Standard.



ADJOINING QUADRANGLES

4 Leadbetter Island 5 Isle Au Haut West

6 Matinicus OE NW

7 Matinicus OE N

8 Matinicus OE NE



