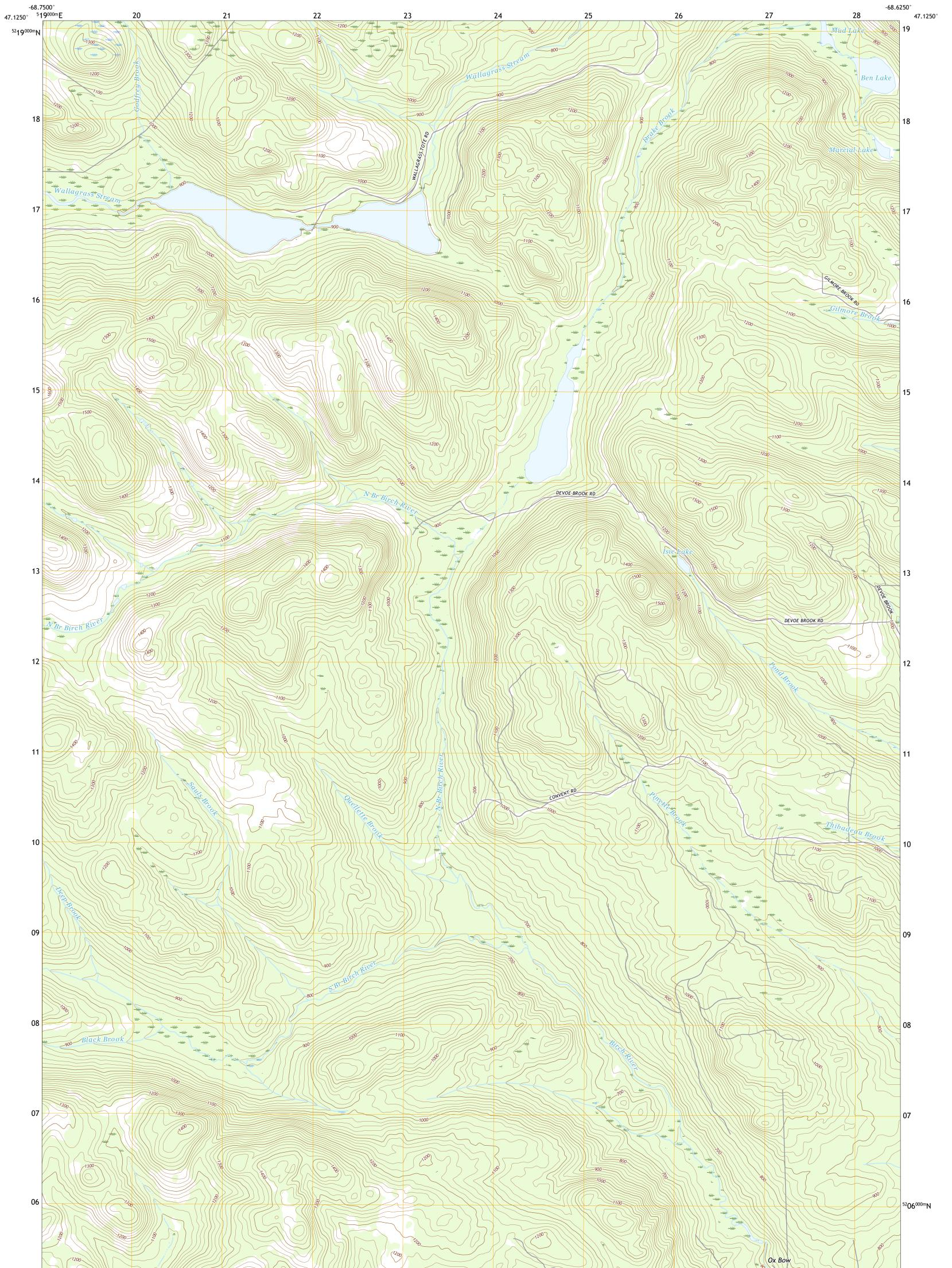



The National Map US Topo

WALLAGRASS LAKES QUADRANGLE MAINE - AROOSTOOK COUNTY 7.5-MINUTE SERIES



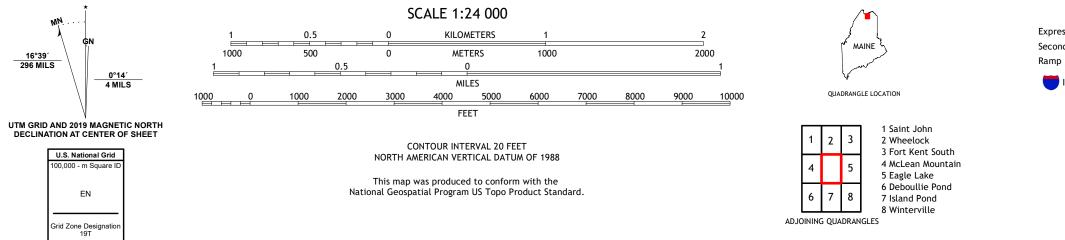


**Produced by the United States Geological Survey** North American Datum of 1983 (NAD83) World Geodetic System of 1984 (WGS84). Projection and 1 000-meter grid:Universal Transverse Mercator, Zone 19T This map is not a legal document. Boundaries may be generalized for this map scale. Private lands within government reservations may not be shown. Obtain permission before entering private lands.

.....NAIP, August 2018 - September 2018 U.S. Census Bureau, 2017 .....GNIS, 1980 - 2013 ......National Hydrography Dataset, 1899 - 2017 .....National Elevation Dataset, 2005 - 2014 .....Multiple sources; see metadata file 2018 - 2019 Imagery.... Roads..... Names..... Wetlands.... ..FWS National Wetlands Inventory 1986

MN

16°39′ 296 MILS





WALLAGRASS LAKES, ME

2021

