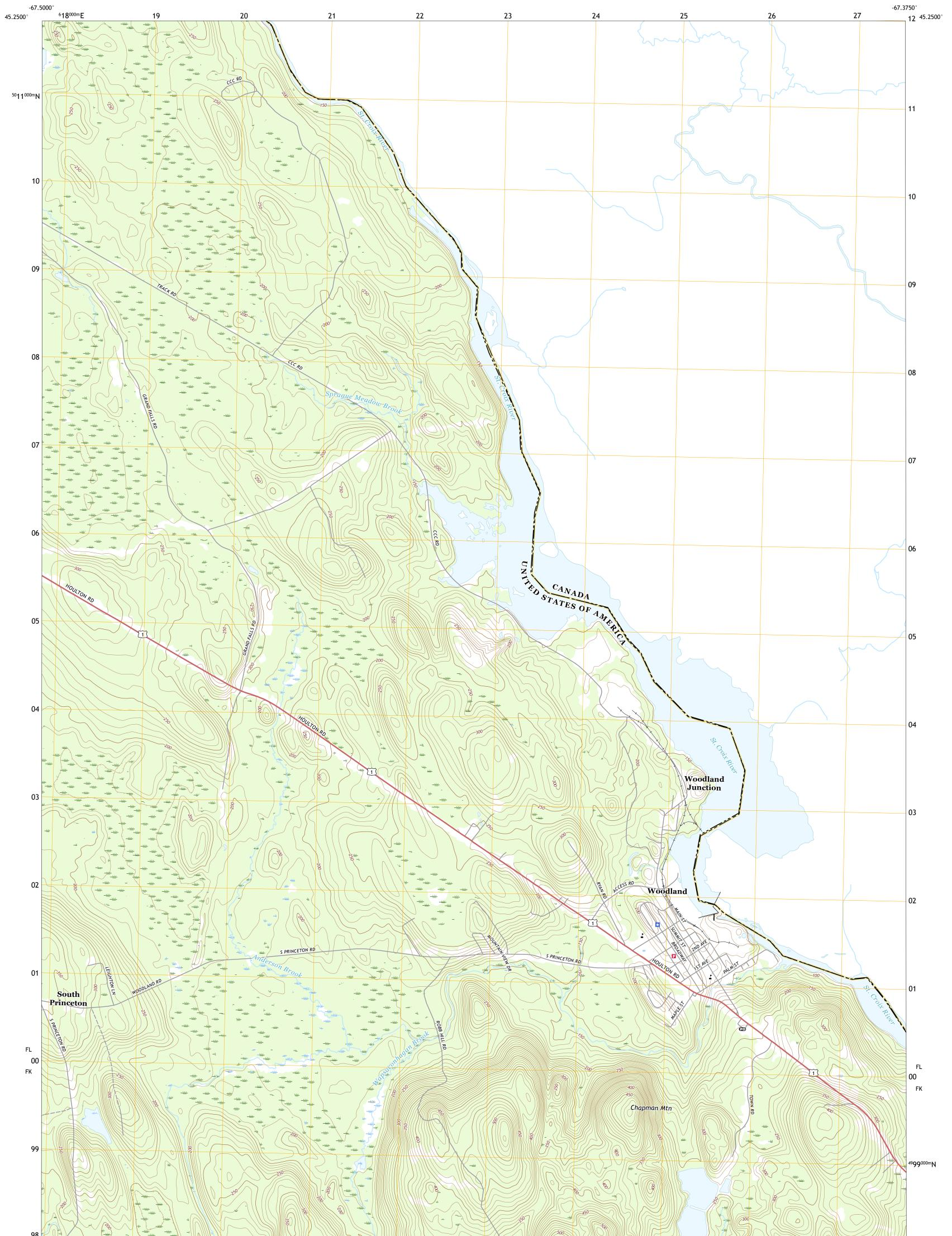



The National Map US Topo WOODLAND QUADRANGLE MAINE - WASHINGTON COUNTY 7.5-MINUTE SERIES





Produced by the United States Geological Survey North American Datum of 1983 (NAD83) World Geodetic System of 1984 (WGS84). Projection and 1 000-meter grid:Universal Transverse Mercator, Zone 19T This map is not a legal document. Boundaries may be generalized for this map scale. Private lands within government reservations may not be shown. Obtain permission before entering private lands.

 Imagery.......NAIP, July 2015 - November 2015

 Roads......U.S.
 Census

 Bureau,
 2017

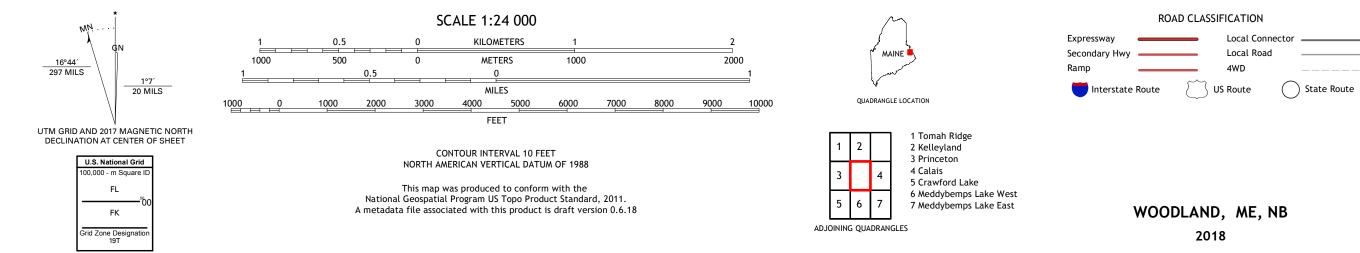
 Names......GNIS, 1980 - 2017

 Hydrography......GNIS, 1980 - 2015

 Contours.....National Hydrography Dataset, 2006 - 2015

 Contours.....Nutiple sources; see metadata file 2014 - 2016

 Wetlands......FWS National Wetlands Inventory 1984 - 2009



NSN. 7 6 4 3 0 1 6 3 7 0 6 0 1 NGA REF NO. USGSX24 K 4 9 7 6 5