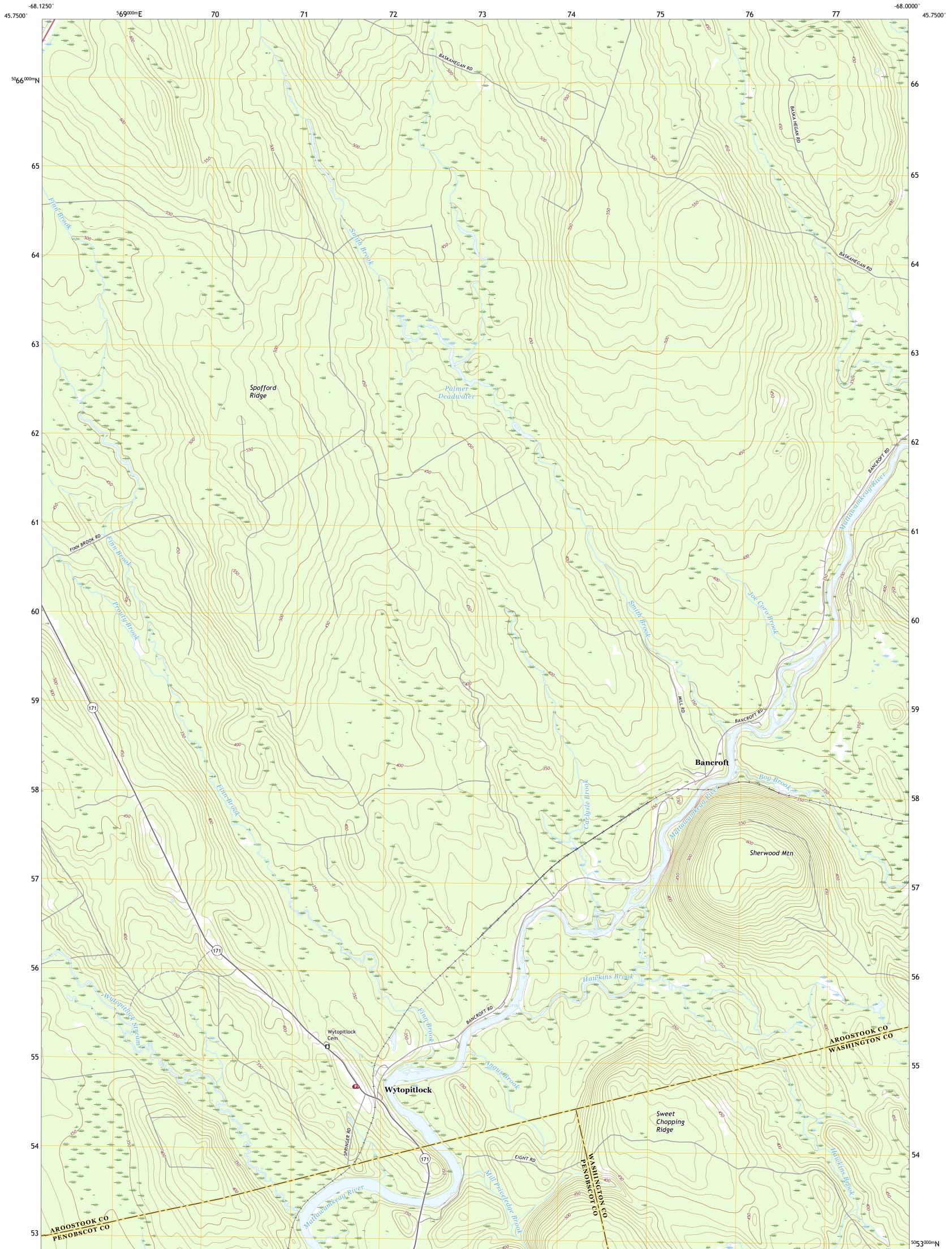
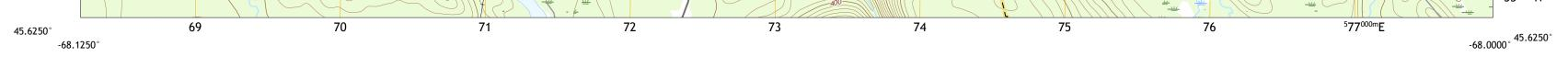


WYTOPITLOCK QUADRANGLE MAINE 7.5-MINUTE SERIES





Produced by the United States Geological Survey North American Datum of 1983 (NAD83) World Geodetic System of 1984 (WGS84). Projection and 1 000-meter grid:Universal Transverse Mercator, Zone 19T This map is not a legal document. Boundaries may be generalized for this map scale. Private lands within government reservations may not be shown. Obtain permission before entering private lands.

 Imagery......NAIP, July 2015 - November 2015

 Roads......U.S.
 Census Bureau, 2017

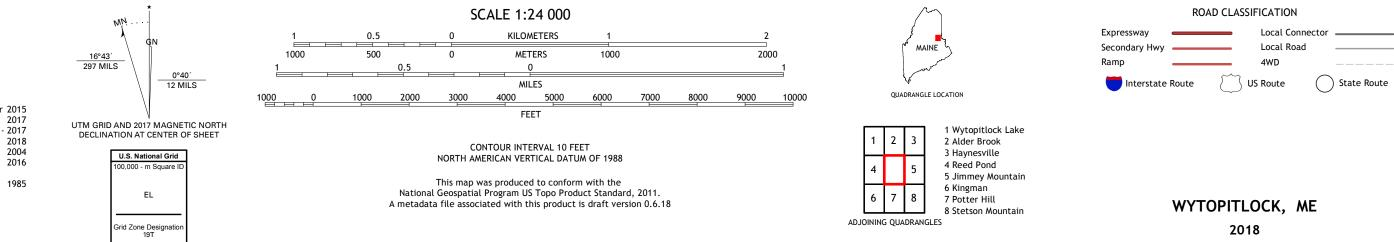
 Names......GNIS, 1980 - 2017

 Hydrography......National Hydrography Dataset, 2005 - 2018

 Contours.....National Elevation Dataset, 2004

 Boundaries......Multiple sources; see metadata file 2014 - 2016

 Wetlands......FWS National Wetlands Inventory 1984 - 1985



NSN. 7643016370606 NSN. 7643016370606 NGA REF NO. USGSX24K72596