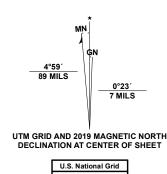


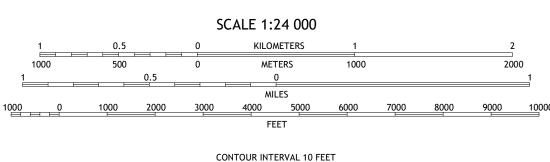
National

Wetlands



EM

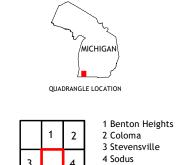
Grid Zone Designati 16T



NORTH AMERICAN VERTICAL DATUM OF 1988

This map was produced to conform with the National Geospatial Program US Topo Product Standard, 2011.

A metadata file associated with this product is draft version 0.6.18



ADJOINING QUADRANGLES

5 Bridgman

6 Baroda

7 Berrien Springs

