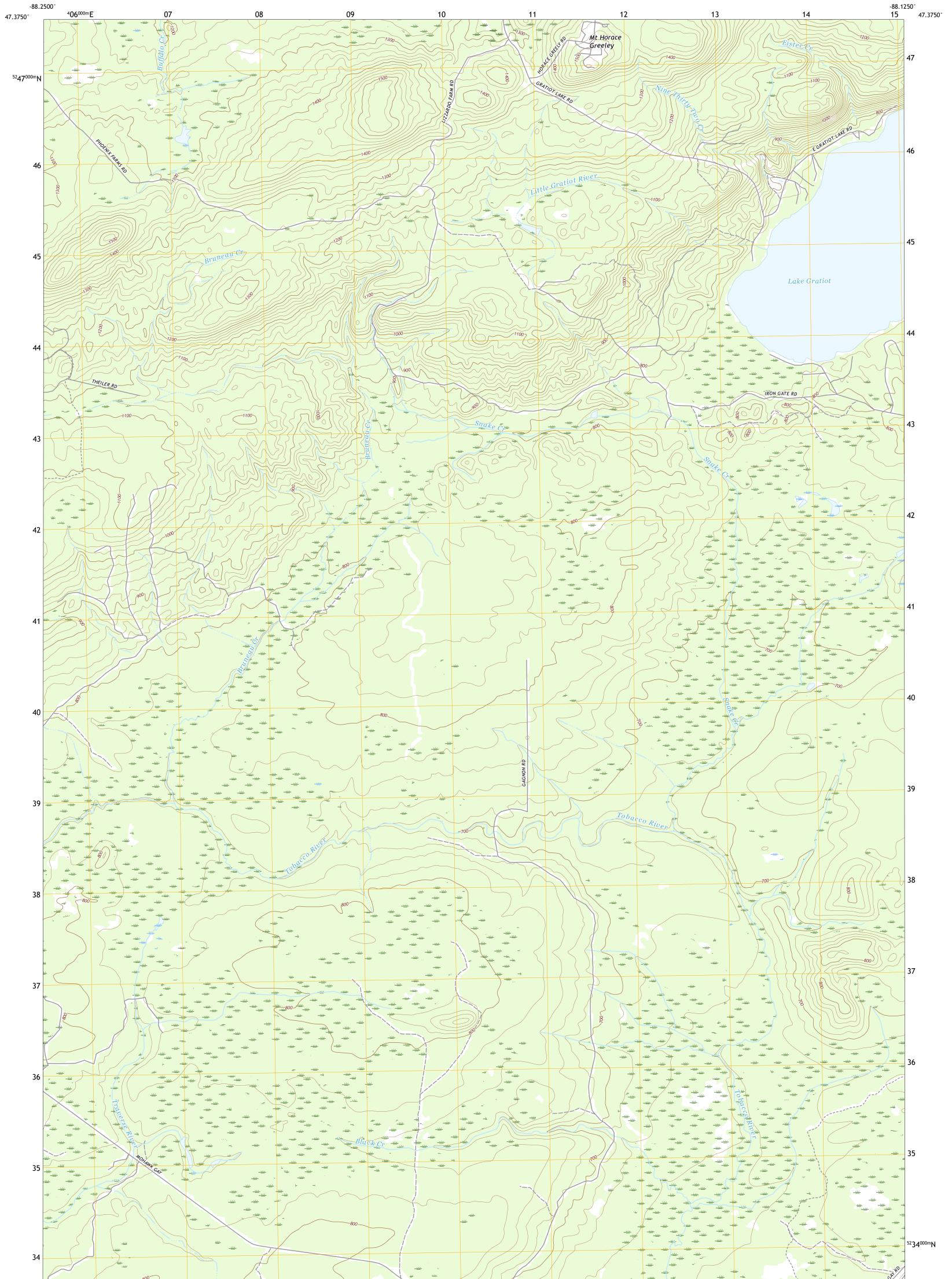
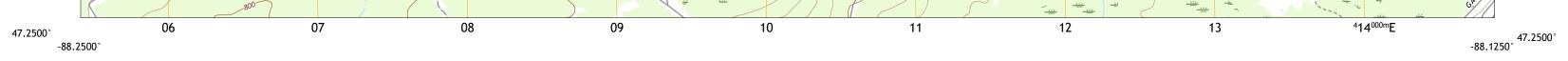


U.S. DEPARTMENT OF THE INTERIOR U.S. GEOLOGICAL SURVEY



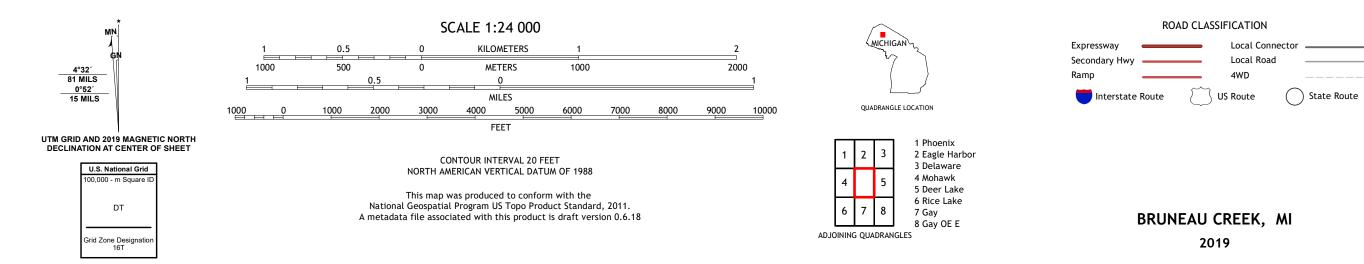
BRUNEAU CREEK QUADRANGLE MICHIGAN - KEWEENAW COUNTY 7.5-MINUTE SERIES





**Produced by the United States Geological Survey** North American Datum of 1983 (NAD83) World Geodetic System of 1984 (WGS84). Projection and 1 000-meter grid:Universal Transverse Mercator, Zone 16T This map is not a legal document. Boundaries may be generalized for this map scale. Private lands within government reservations may not be shown. Obtain permission before entering private lands.

Imagery......NAIP, July 2016 - October 2016 Roads......ONIS, 1980 Hydrography......National Hydrography Dataset, 2002 - 2019 Contours.....National Elevation Dataset, 1998 Boundaries.....Multiple sources; see metadata file 2017 - 2018 Public Land Survey System......BLM, 2018 Wetlands. Inventory 2005



NSN. 7643016370779 NGA REF NO. USGSX24K5785