


-84.0000°



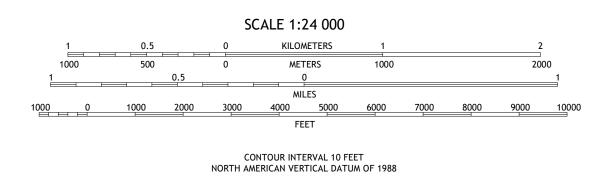
GN

KH Grid Zone Designatic

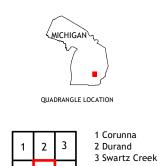
16T

17T

40°N



This map was produced to conform with the National Geospatial Program US Topo Product Standard, 2011. A metadata file associated with this product is draft version 0.6.18



ADJOINING QUADRANGLES

4 Corunna SE 5 Linden 6 Fowlerville 7 Oak Grove

8 Hartland



