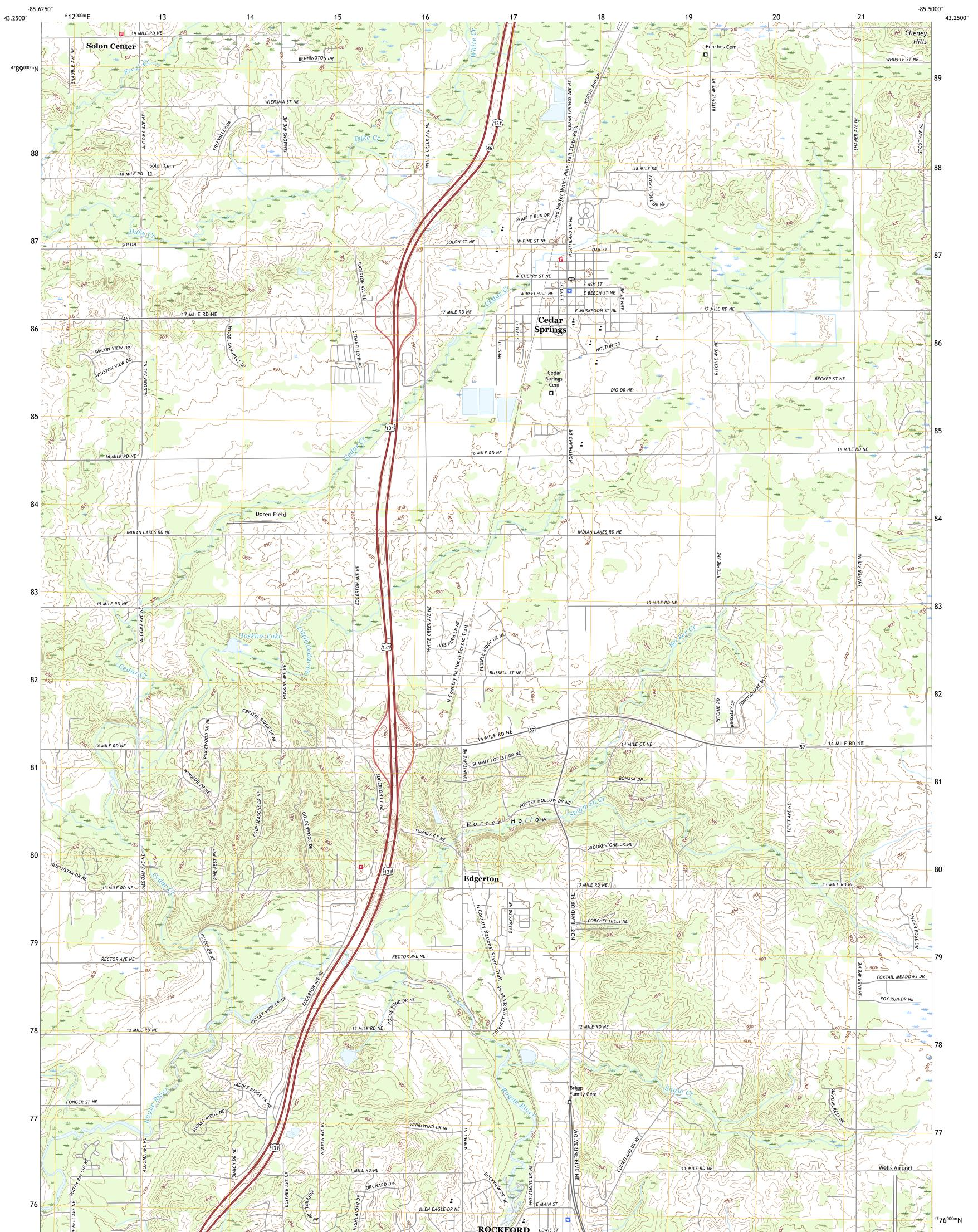
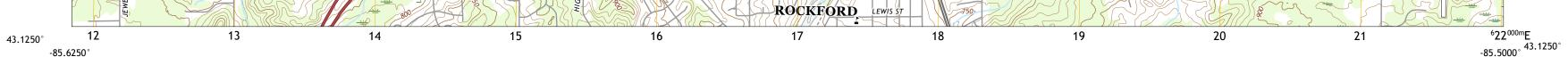


U.S. DEPARTMENT OF THE INTERIOR U.S. GEOLOGICAL SURVEY



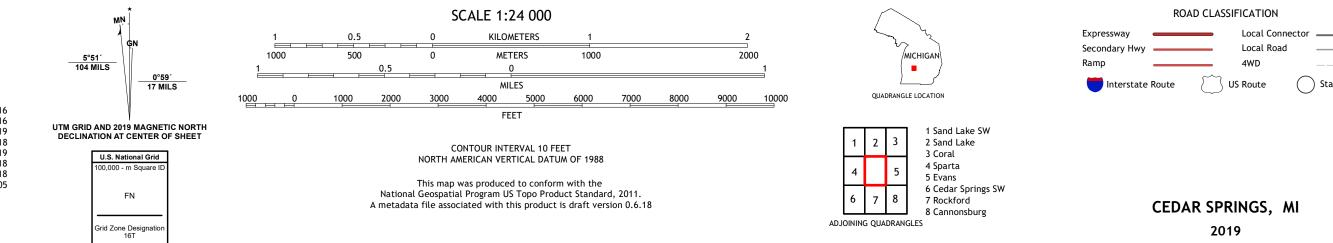
CEDAR SPRINGS QUADRANGLE MICHIGAN - KENT COUNTY 7.5-MINUTE SERIES





Produced by the United States Geological Survey North American Datum of 1983 (NAD83) World Geodetic System of 1984 (WGS84). Projection and 1 000-meter grid:Universal Transverse Mercator, Zone 16T This map is not a legal document. Boundaries may be generalized for this map scale. Private lands within government reservations may not be shown. Obtain permission before entering private lands.

Imagery..... Roads...... Names.....NAIP, July 2016 - October 2016 U.S. Census Bureau, 2016GNIS, 1980 - 2019 GNIS, 1980 - 2019 Hydrography.......National Hydrography Dataset, 1899 - 2018 Contours......National Elevation Dataset, 2019 Boundaries......Multiple sources; see metadata file 2017 - 2018 Public Land Survey System......BLM, 2018 Wetlands......BLM, 2018



NSN. 7643016370818

State Route