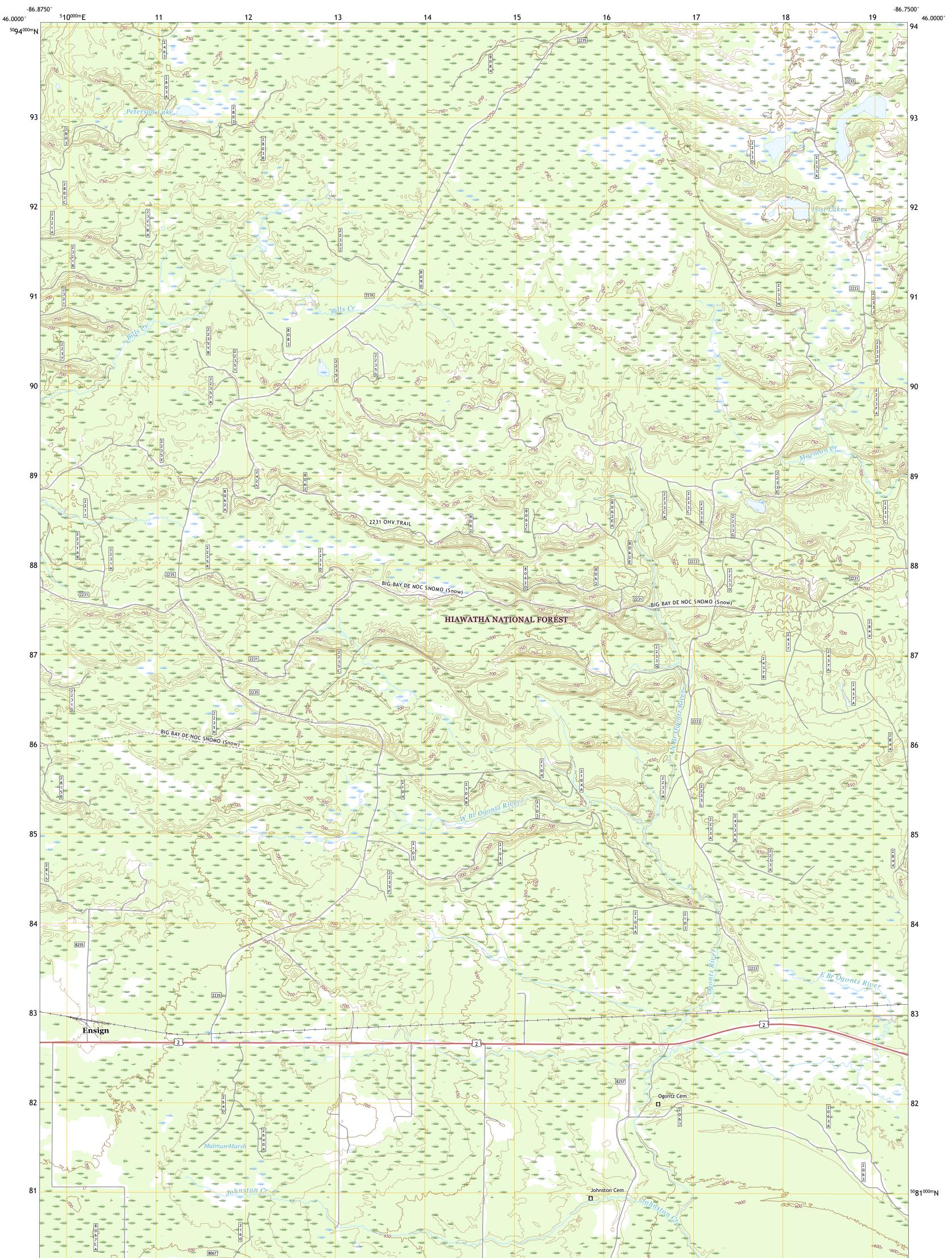




ENSIGN QUADRANGLE MICHIGAN - DELTA COUNTY 7.5-MINUTE SERIES





Produced by the United States Geological Survey North American Datum of 1983 (NAD83) World Geodetic System of 1984 (WGS84). Projection and 1 000-meter grid:Universal Transverse Mercator, Zone 16T This map is not a legal document. Boundaries may be generalized for this map scale. Private lands within government reservations may not be shown. Obtain permission before entering private lands.

.....NAIP, July 2016 - October 2016 

 Imagery
 NAIP, July 2016 - October 2016

 Roads
 U.S. Census Bureau, Not Available

 Roads within US Forest Service Lands
 Not Available

 with limited Forest Service updates, 2013
 Names.

 Names.
 GNIS, 1980 - 2018

 Hydrography
 National Hydrography Dataset, 2003 - 2019

 Contours
 National Elevation Dataset, 2018

 Boundaries
 Multiple sources; see metadata file 2017 - 2018


 Public Land Survey System
 BLM, 2018

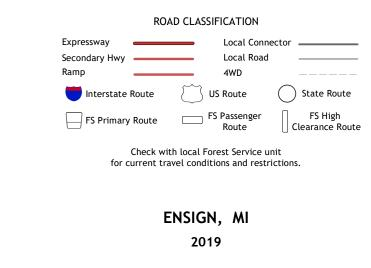
 Wetlands
 Inventory 2005

Imagery..... Roads.....

MN

5°24′ 96 MILS





CHIGA

1 Baker Creek 2 Poplar Lake

3 Waco Lake 4 Rapid River

5 Saint Jacques

6 Maywood

7 Ogontz

8 Nahma

## NSN. 7 6 4 3 0 1 6 3 7 0 9 6 4 NGA REF NO. US GS X 2 4 K 1 4 4 3 1