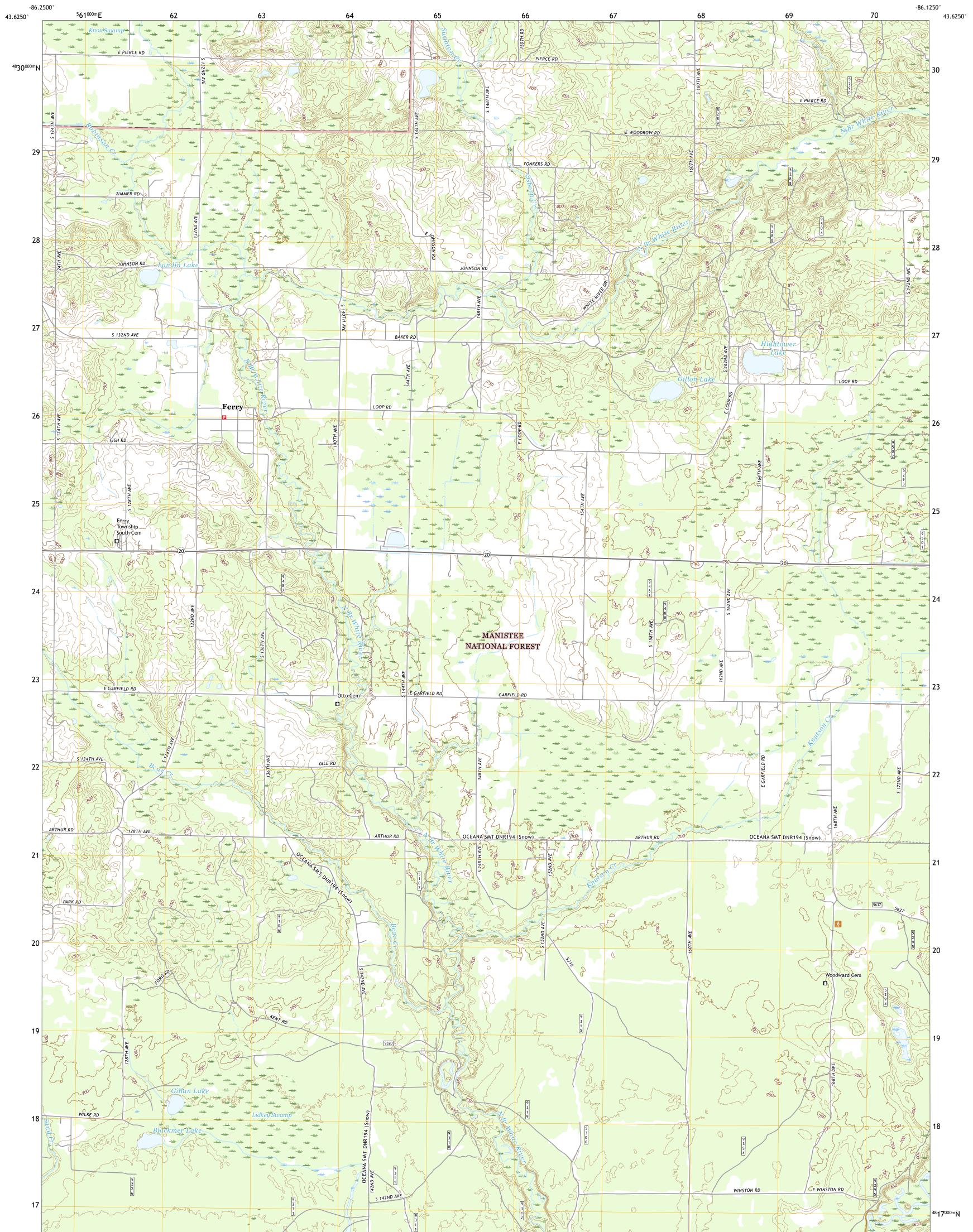


U.S. DEPARTMENT OF THE INTERIOR U.S. GEOLOGICAL SURVEY



USEST SEPARCE USEST SEPARCE

FERRY QUADRANGLE MICHIGAN - OCEANA COUNTY 7.5-MINUTE SERIES

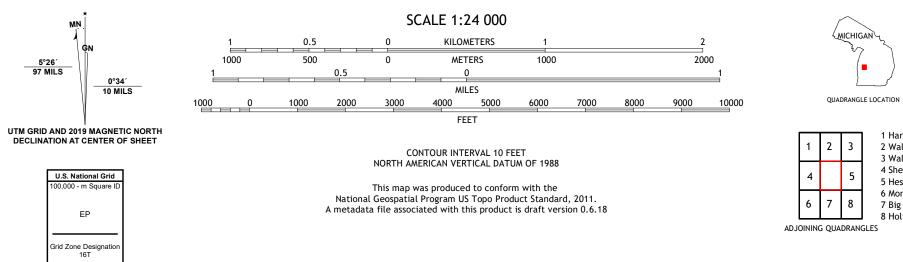


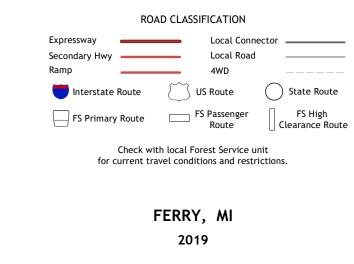


Produced by the United States Geological Survey North American Datum of 1983 (NAD83) World Geodetic System of 1984 (WGS84). Projection and 1 000-meter grid:Universal Transverse Mercator, Zone 16T This map is not a legal document. Boundaries may be generalized for this map scale. Private lands within government reservations may not be shown. Obtain permission before entering private lands.

MN

5°26′ 97 MILS





1 Hart

5 Hesperia

6 Montague

8 Holton

7 Big Blue Lake

2 Walkerville West

3 Walkerville East 4 Shelby

