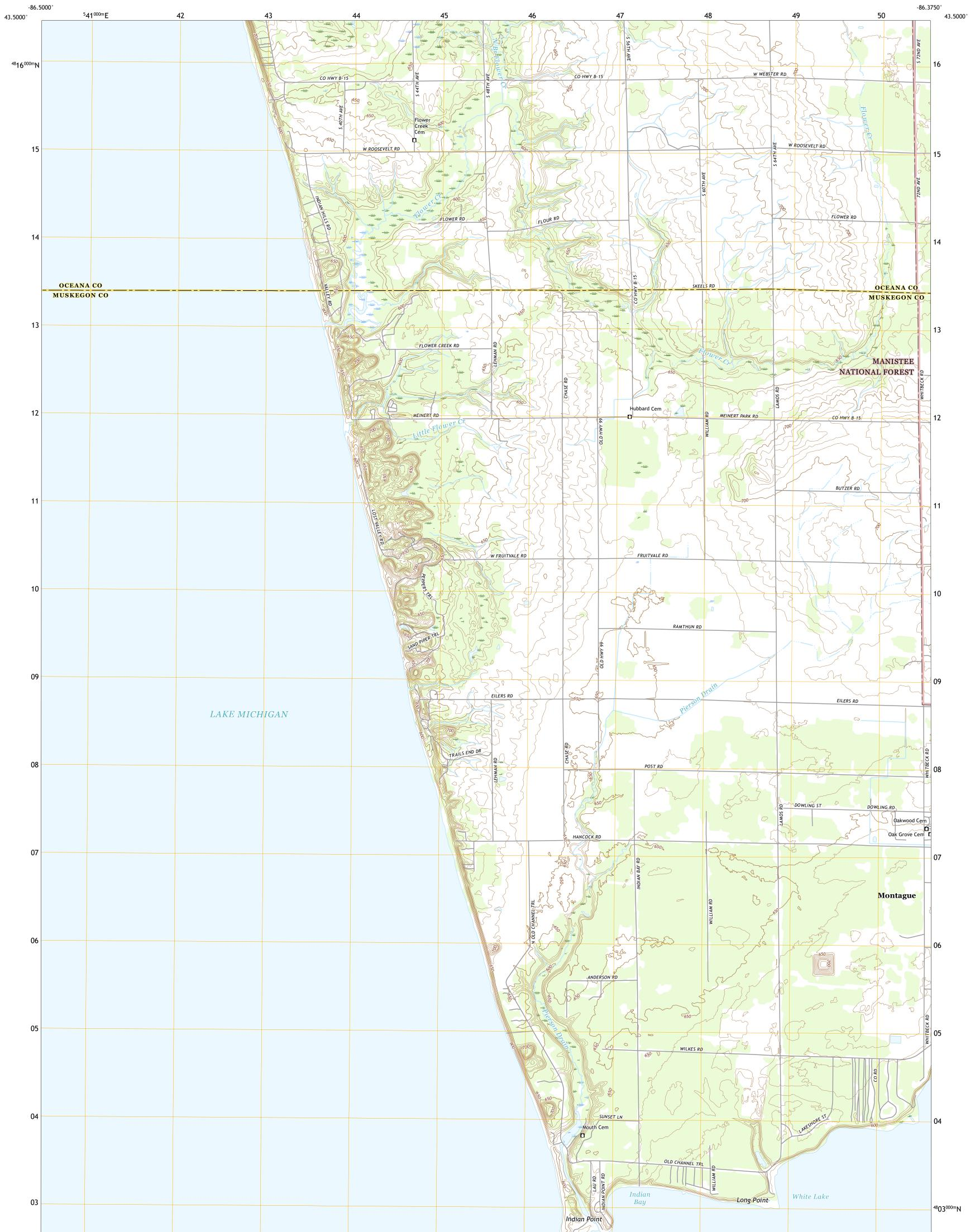




USEST SEPARCE USEST SEPARCE

FLOWER CREEK QUADRANGLE MICHIGAN 7.5-MINUTE SERIES






Produced by the United States Geological Survey North American Datum of 1983 (NAD83) World Geodetic System of 1984 (WGS84). Projection and 1 000-meter grid:Universal Transverse Mercator, Zone 16T This map is not a legal document. Boundaries may be generalized for this map scale. Private lands within government reservations may not be shown. Obtain permission before entering private lands.

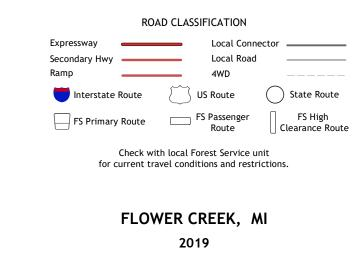
```
.....NAIP, July 2016 - October 2016
Imagery.....
Roads.....
```

MN

EP

5°13′ 93 MILS





3 Shelby

6 Dalton

4 Montague

