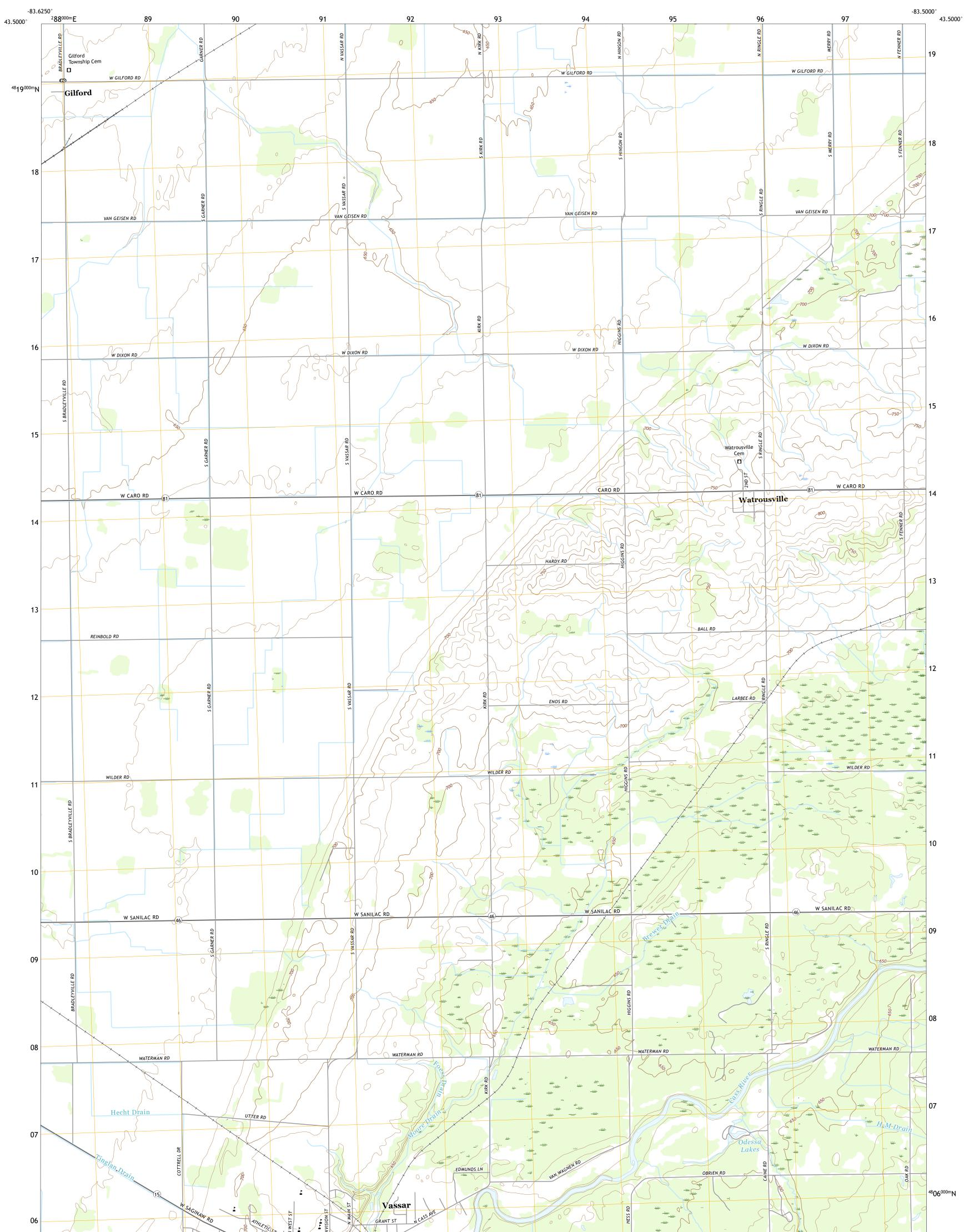




GILFORD QUADRANGLE MICHIGAN - TUSCOLA COUNTY 7.5-MINUTE SERIES





Produced by the United States Geological Survey North American Datum of 1983 (NAD83) World Geodetic System of 1984 (WGS84). Projection and 1 000-meter grid:Universal Transverse Mercator, Zone 17T This map is not a legal document. Boundaries may be generalized for this map scale. Private lands within government reservations may not be shown. Obtain permission before entering private lands.

Imagery..... Roads..... Names.....NAIP, July 2016 - October 2016U.S. Census Bureau, 2016GNIS, 1980 - 2019

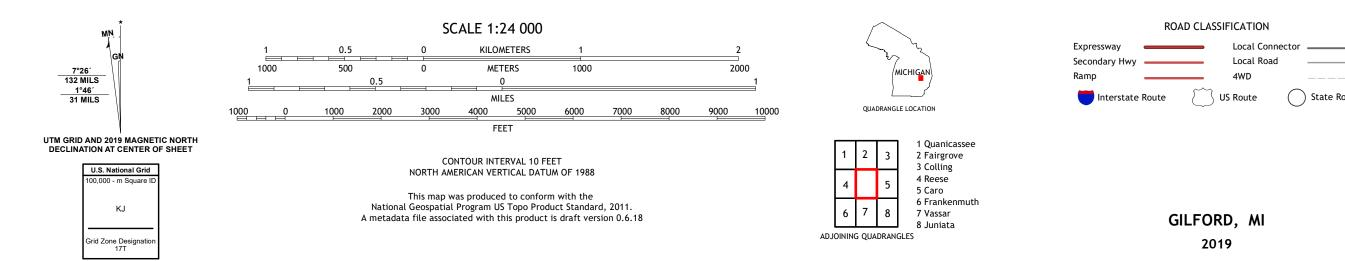
 National
 Hydrography
 Dataset, 2006 - 2019


 Contours
 National
 Elevation
 Dataset, 2013

 Boundaries
 Multiple
 sources; see
 metadata
 file
 2017 - 2018

 Public
 Land
 Survey
 System
 BLM, 2018

 Wetlands
 FWS
 National
 Wetlands
 Inventory
 2005





State Route