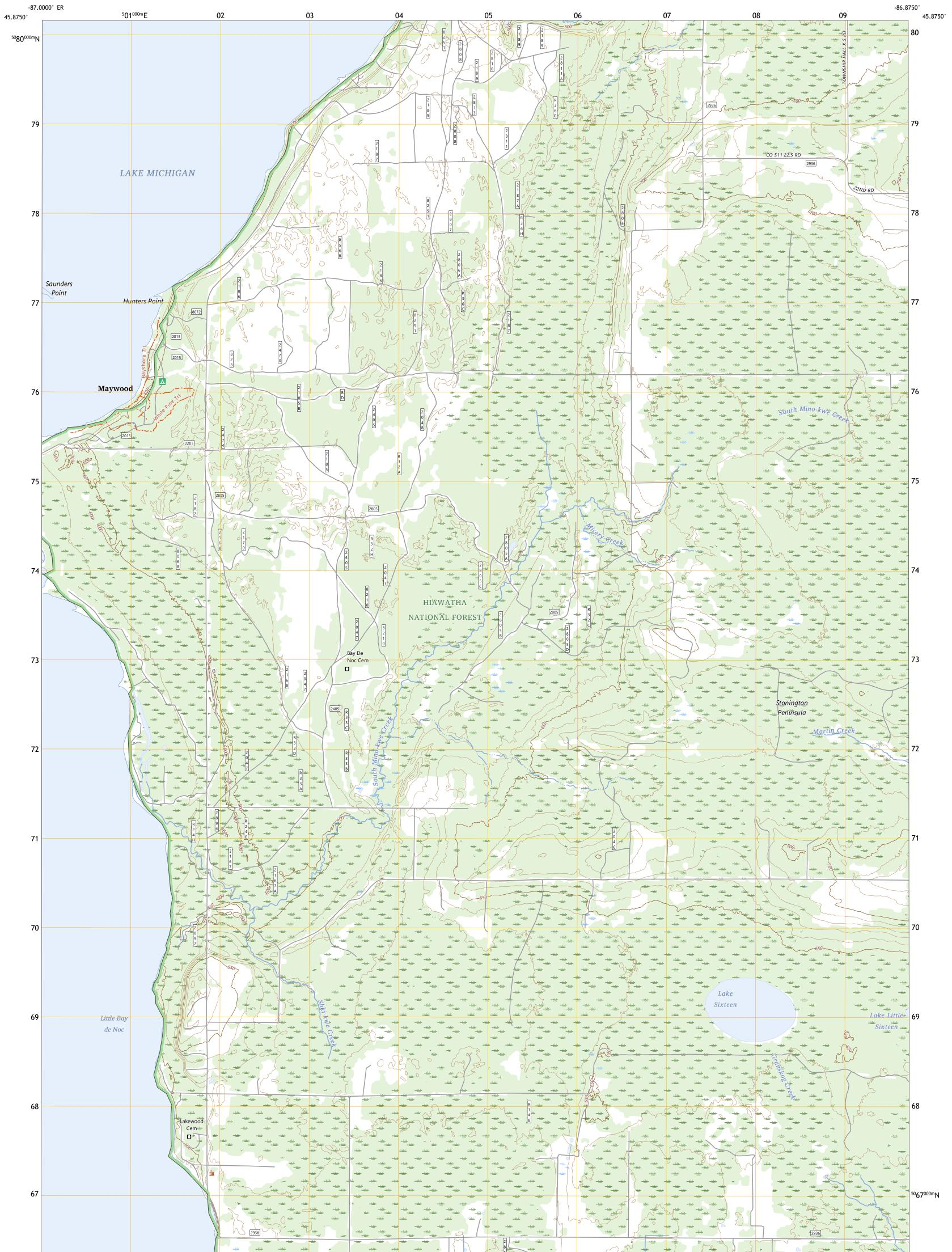


The National Map US Topo

UTST STATE

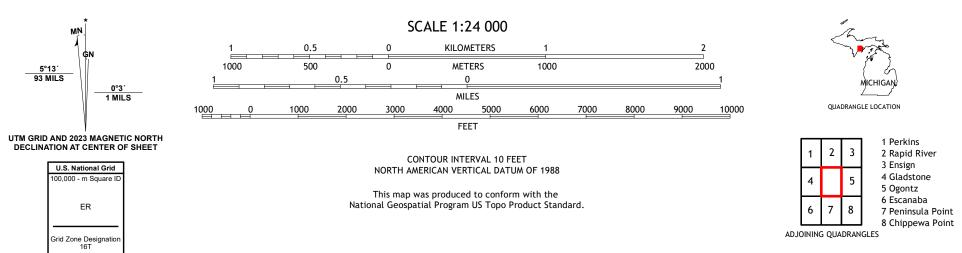
MAYWOOD QUADRANGLE MICHIGAN - DELTA COUNTY 7.5-MINUTE SERIES



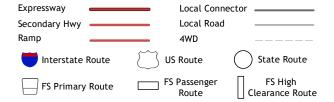


Produced by the United States Geological Survey North American Datum of 1983 (NAD83) World Geodetic System of 1984 (WGS84). Projection and 1 000-meter grid:Universal Transverse Mercator, Zone 16T This map is not a legal document. Boundaries may be generalized for this map scale. Private lands within government reservations may not be shown. Obtain permission before entering private lands.

Imagery......NAIP, July 2020 - September 2020 Roads......NAIP, July 2020 - September 2020 Roads within US Forest Service Lands.......FSTopo Data with limited Forest Service updates, 2016 Names.......GNIS, 1980 - 2023 Hydrography......National Hydrography Dataset, 2003 - 2021 Contours......National Elevation Dataset, 2018 Boundaries......Multiple sources; see metadata file 2017 - 2022 Public Land Survey System......BLM, 2018 Wetlands......BLM, 2018



ROAD CLASSIFICATION



Check with local Forest Service unit for current travel conditions and restrictions.

MAYWOOD, MI

2023