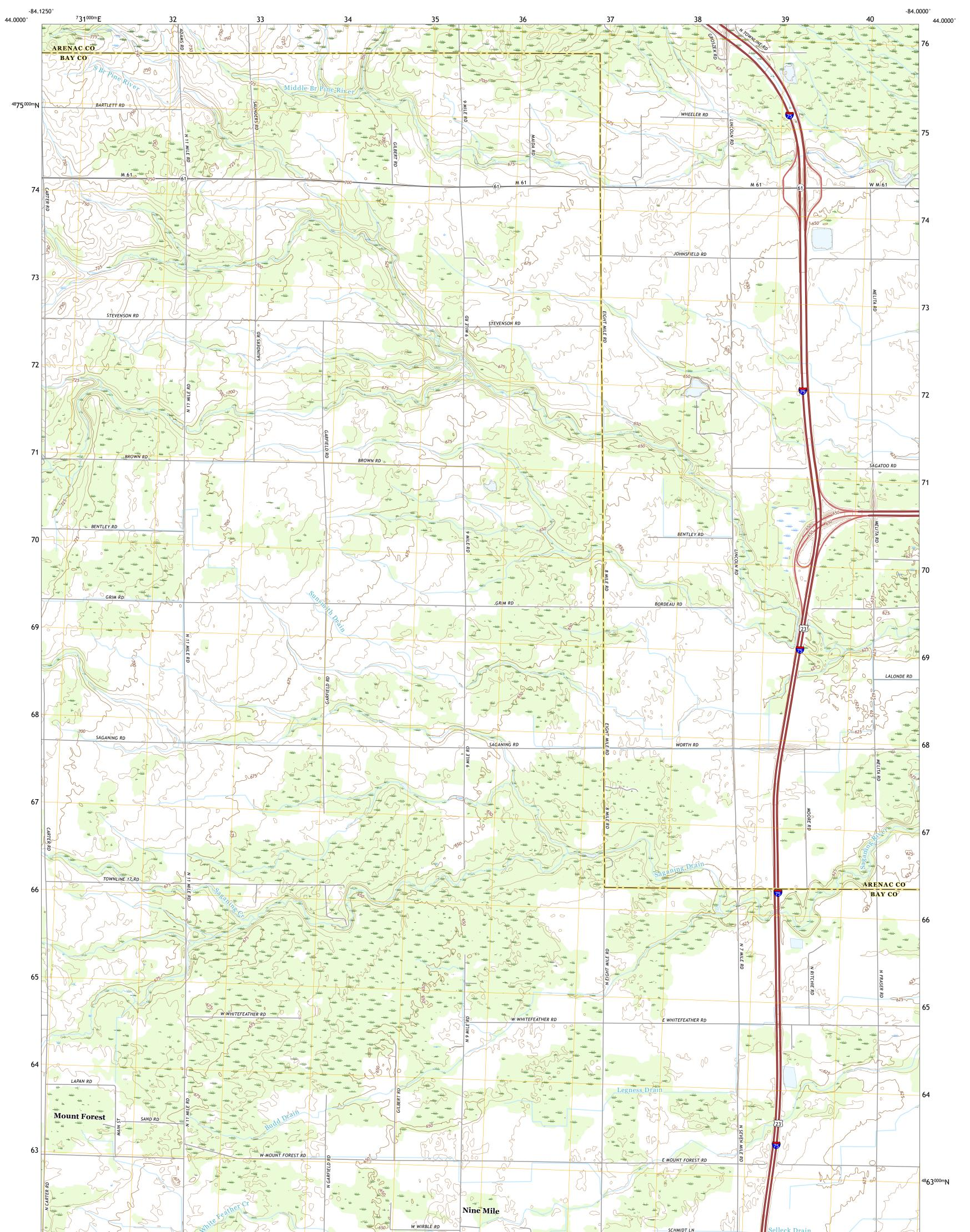






MOUNT FOREST QUADRANGLE MICHIGAN 7.5-MINUTE SERIES





Produced by the United States Geological Survey North American Datum of 1983 (NAD83) World Geodetic System of 1984 (WGS84). Projection and 1 000-meter grid:Universal Transverse Mercator, Zone 16T This map is not a legal document. Boundaries may be generalized for this map scale. Private lands within government reservations may not be shown. Obtain permission before entering private lands.

Imagery......NAIP, July 2016 - October 2016 Roads......U.S. Census Bureau, 2016 Names.......GNIS, 1980 Hydrography.....National Hydrography Dataset, 1899 - 2019 Contours.....National Elevation Dataset, 2019 Boundaries......Multiple sources; see metadata file 2017 - 2018 Public Land Survey System......BLM, 2018 Wetlands......BLM, 2005



NSN. 7 6 4 3 0 1 6 3 7 1 4 0 6 NGA REF NO. US GS X 2 4 K 3 0 5 8 9