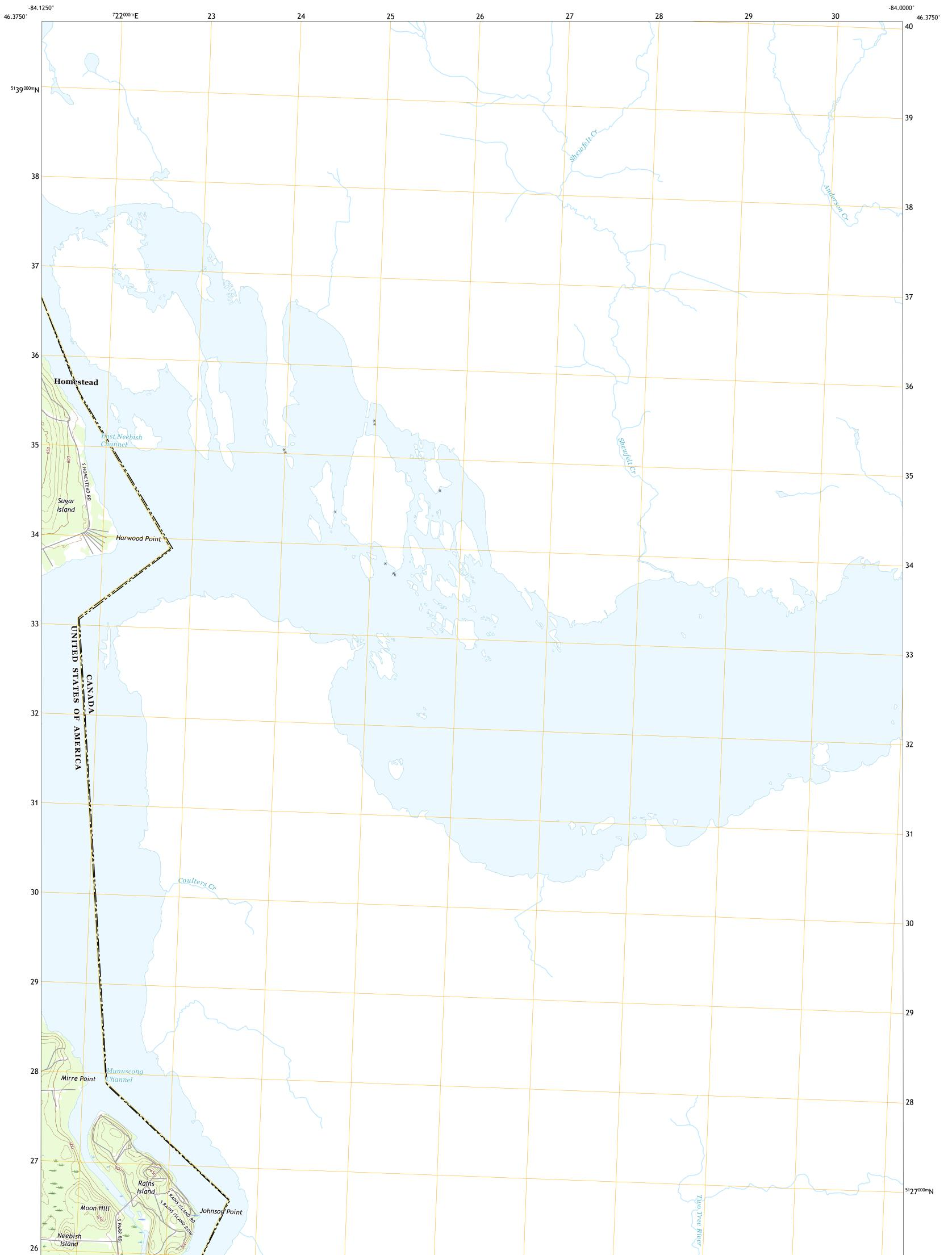





OAK RIDGE OE E QUADRANGLE MICHIGAN - CHIPPEWA COUNTY 7.5-MINUTE SERIES





Produced by the United States Geological Survey North American Datum of 1983 (NAD83) World Geodetic System of 1984 (WGS84). Projection and 1 000-meter grid:Universal Transverse Mercator, Zone 16T This map is not a legal document. Boundaries may be generalized for this map scale. Private lands within government reservations may not be shown. Obtain permission before entering private lands.

 Imagery......NAIP, August 2016 - October 2016

 Roads.....U.S.
 Census
 Bureau,
 2016

 Names......GNIS, 1980 - 2015

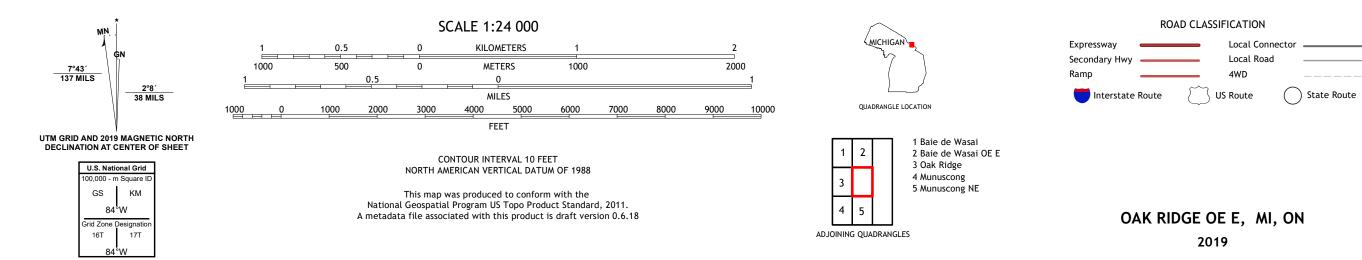
 Hydrography.
 National Hydrography Dataset, 2002 - 2019

 Contours.....National Elevation Dataset, 2019

 Boundaries.....Multiple sources; see metadata file 2015

 Public Land Survey System......BLM, 2018

 Wetlands.....FWS National Wetlands Inventory 2005



NSN. 7 6 4 3 0 1 6 3 7 1 4 7 4 NGA REF NO. US GSX24 K 7 6 3 8 8