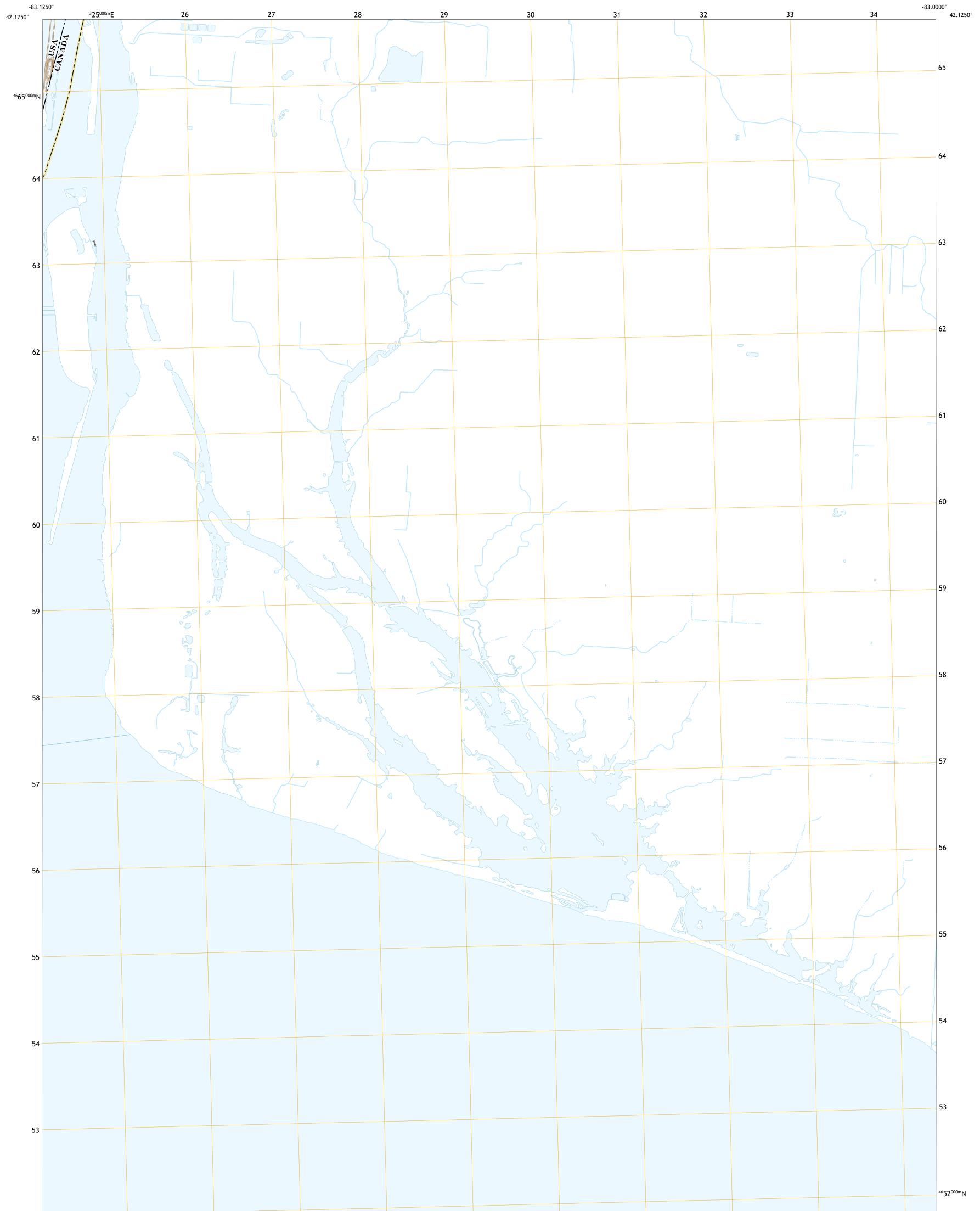





ROCKWOOD OE E QUADRANGLE MICHIGAN - WAYNE COUNTY 7.5-MINUTE SERIES





Produced by the United States Geological Survey North American Datum of 1983 (NAD83) World Geodetic System of 1984 (WGS84). Projection and 1 000-meter grid:Universal Transverse Mercator, Zone 17T This map is not a legal document. Boundaries may be generalized for this map scale. Private lands within government reservations may not be shown. Obtain permission before entering private lands.

 Imagery......NAIP, Not Available

 Roads.....U.S. Census Bureau, Not Available

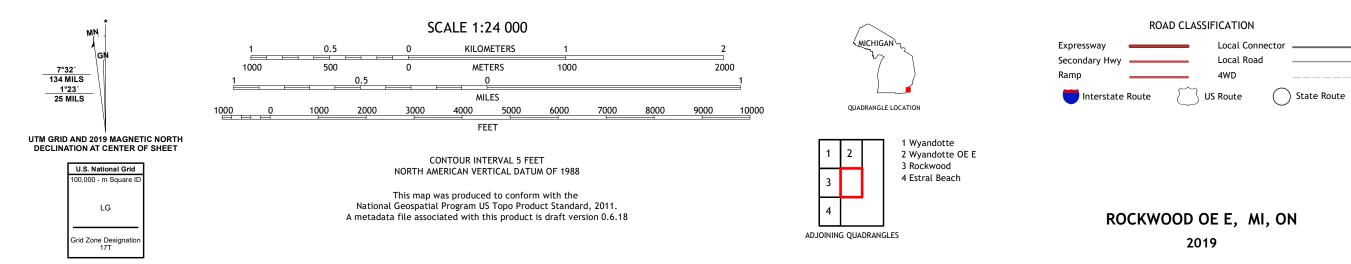
 Names.....GNIS, 1980 - 2007

 Hydrography.....National Hydrography Dataset, 1899 - 2019

 Contours.....National Elevation Dataset, 2019

 Boundaries.....Multiple sources; see metadata file 2015

 Wetlands.....FWS National Wetlands Inventory Not Available



NSN. 7 6 4 3 0 1 6 3 7 1 6 2 4 NGA REF NO. US GS X 2 4 K 7 6 1 7 1