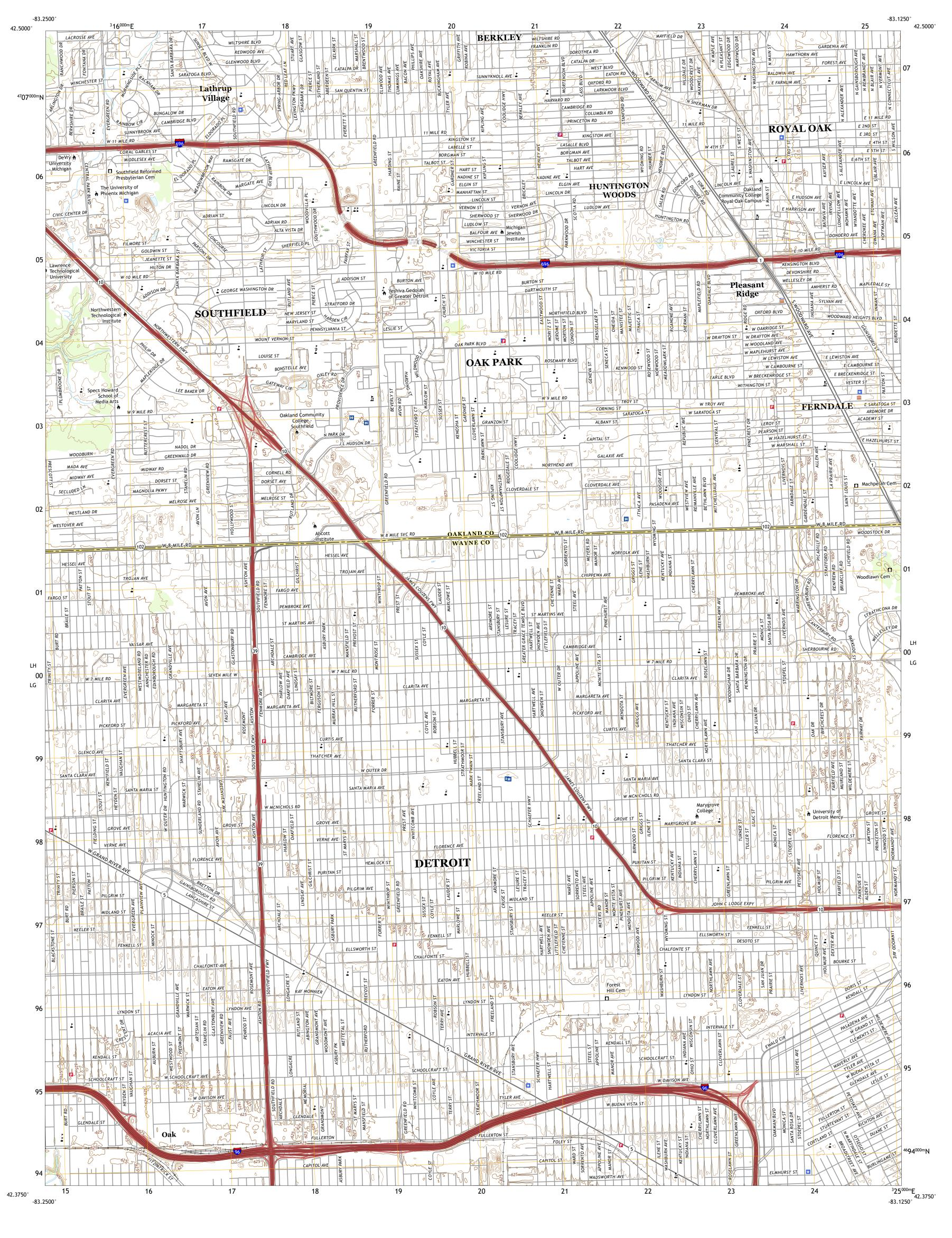


7.5-MINUTE SERIES





National

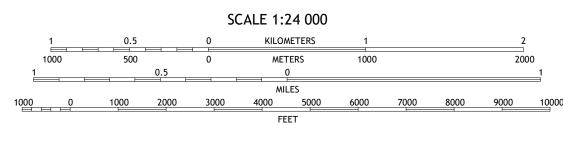
Wetlands



LH

LG

Grid Zone Designa 17T



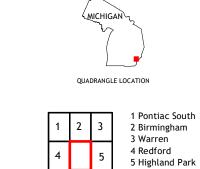
CONTOUR INTERVAL 5 FEET

NORTH AMERICAN VERTICAL DATUM OF 1988

This map was produced to conform with the

National Geospatial Program US Topo Product Standard, 2011.

A metadata file associated with this product is draft version 0.6.18



ADJOINING QUADRANGLES

6 Inkster

7 Dearborn

8 Detroit

