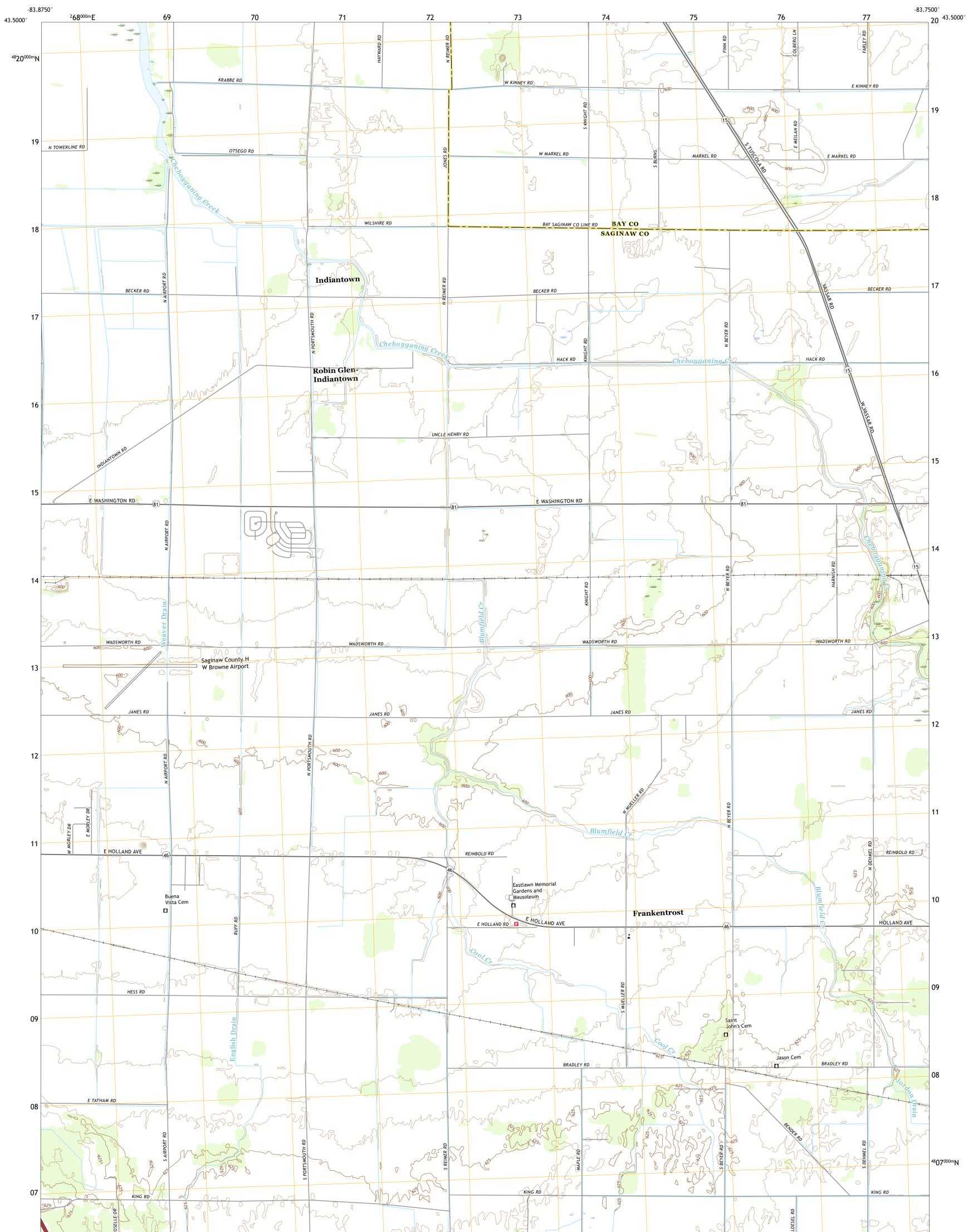





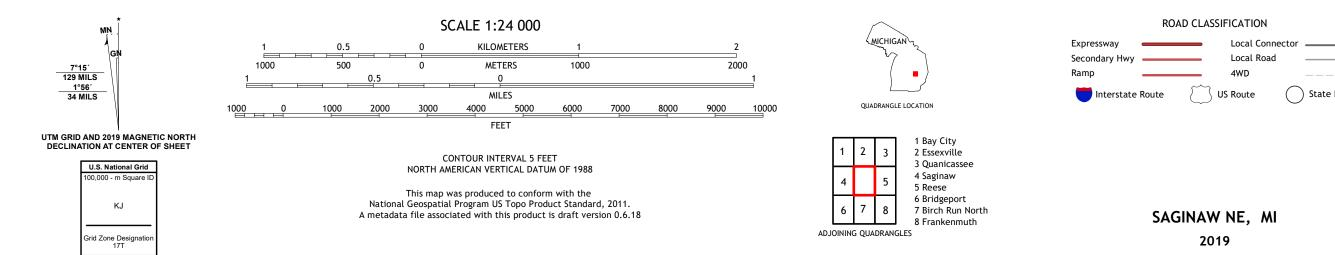
SAGINAW NE QUADRANGLE MICHIGAN 7.5-MINUTE SERIES





Produced by the United States Geological Survey North American Datum of 1983 (NAD83) World Geodetic System of 1984 (WGS84). Projection and 1 000-meter grid:Universal Transverse Mercator, Zone 17T This map is not a legal document. Boundaries may be generalized for this map scale. Private lands within government reservations may not be shown. Obtain permission before entering private lands.

Imagery.... Roads..... Names.....NAIP, July 2016 - October 2016 U.S. Census Bureau, 2016GNIS, 1980 - 2019



NSN. 7643016371646

State Route