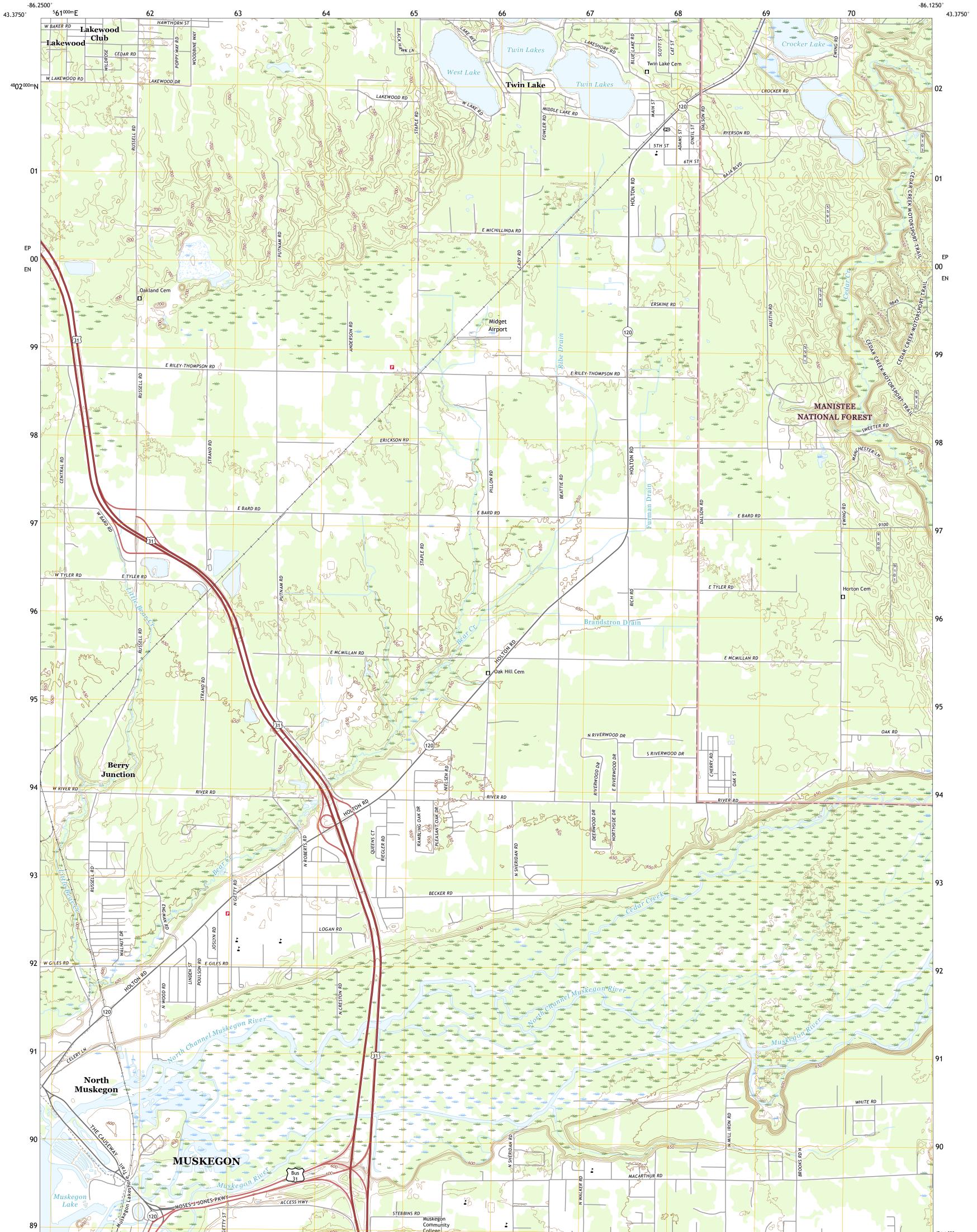



USEST SEPARCE USEST SEPARCE

TWIN LAKE QUADRANGLE MICHIGAN - MUSKEGON COUNTY 7.5-MINUTE SERIES






Produced by the United States Geological Survey North American Datum of 1983 (NAD83) World Geodetic System of 1984 (WGS84). Projection and 1 000-meter grid:Universal Transverse Mercator, Zone 16T This map is not a legal document. Boundaries may be generalized for this map scale. Private lands within government reservations may not be shown. Obtain permission before entering private lands.

.....NAIP, July 2016 - October 2016 Imagery.... Roads.....  MN

EP

EN

5°24′ 96 MILS





1 Montague 2 Big Blue Lake

3 Holton

4 Dalton

5 Wolf Lake

8 Sullivan

6 Muskegon West

7 Muskegon East

## NSN. 7643016371824 NGA REF NO. USGSX24K46113