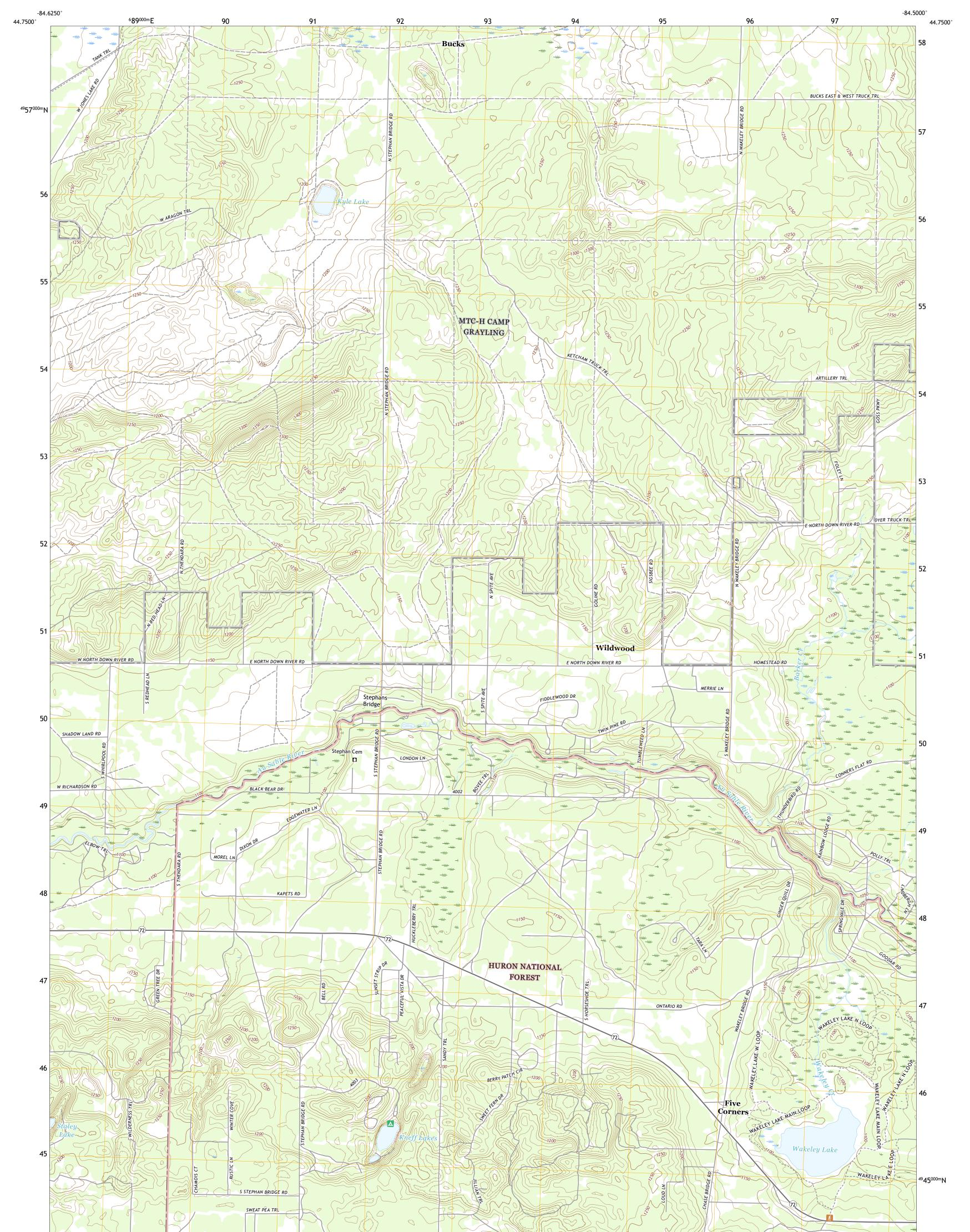


The National Map US Topo

USEST SEPARCE USEST SEPARCE

WAKELEY LAKE QUADRANGLE MICHIGAN - CRAWFORD COUNTY 7.5-MINUTE SERIES






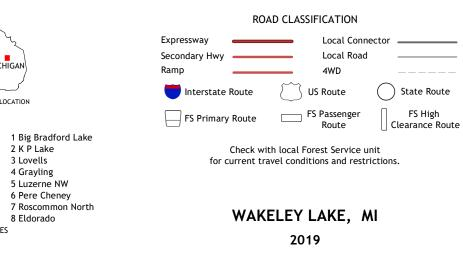
Produced by the United States Geological Survey North American Datum of 1983 (NAD83) World Geodetic System of 1984 (WGS84). Projection and 1 000-meter grid:Universal Transverse Mercator, Zone 16T This map is not a legal document. Boundaries may be generalized for this map scale. Private lands within government reservations may not be shown. Obtain permission before entering private lands.

.....NAIP, September 2016 - October 2016 Imagery.... Roads..... GNIS, 1980 - 2016 Hydrography......GNIS, 1980 - 2019 Contours.....National Hydrography Dataset, 2002 - 2019 Contours.....Multiple sources; see metadata file 2017 - 2018 Public Land Survey System......BLM, 2018 Wetlands.....BLM, 2018 MN

FQ

6°57′ 124 MILS





3 Lovells

## NSN. 7643016371847