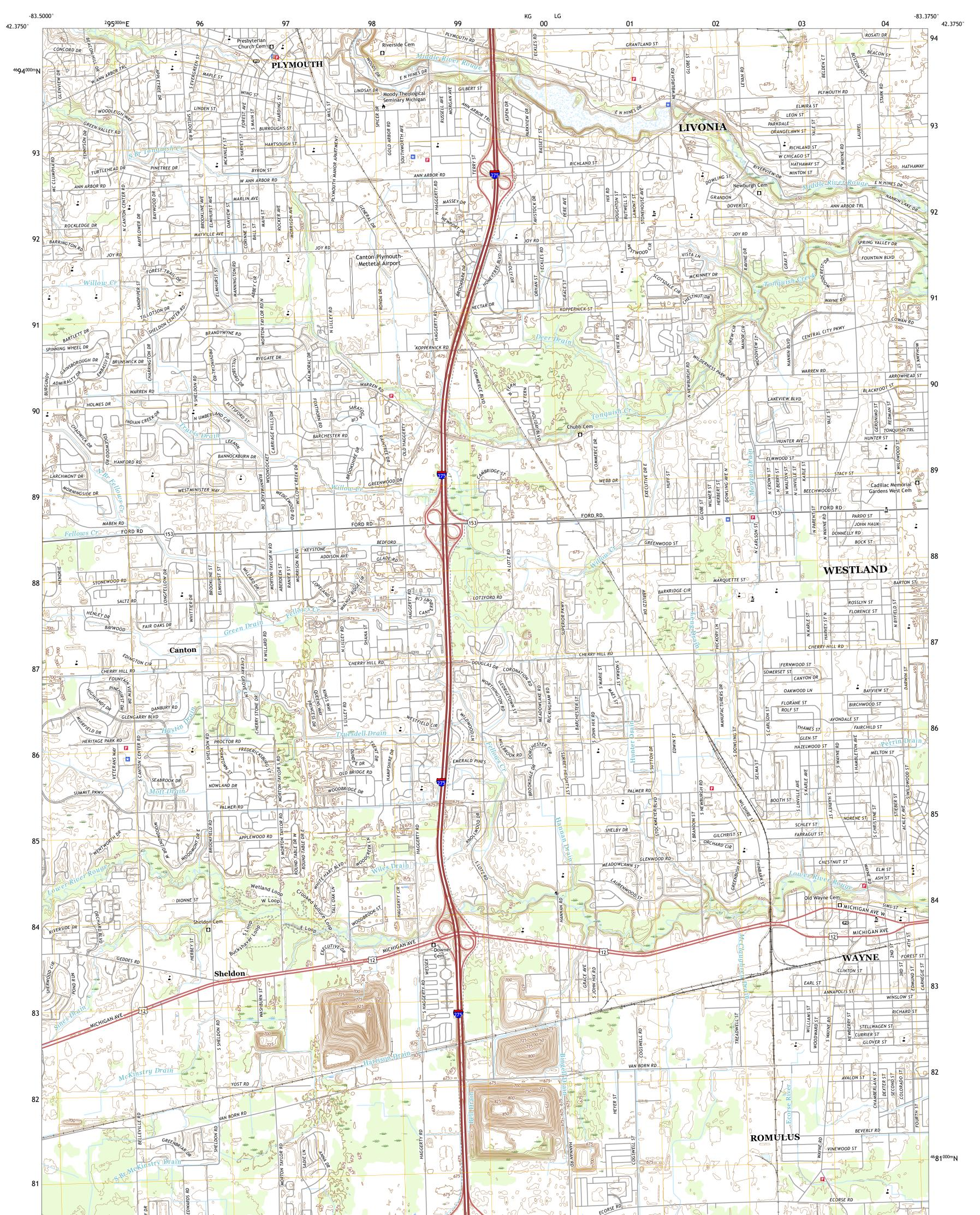



U.S. DEPARTMENT OF THE INTERIOR U.S. GEOLOGICAL SURVEY




WAYNE QUADRANGLE MICHIGAN - WAYNE COUNTY 7.5-MINUTE SERIES





Produced by the United States Geological Survey North American Datum of 1983 (NAD83) World Geodetic System of 1984 (WGS84). Projection and 1 000-meter grid: Universal Transverse Mercator, Zone 17T This map is not a legal document. Boundaries may be generalized for this map scale. Private lands within government reservations may not be shown. Obtain permission before entering private lands.

Imagery.... Roads..... ...NAIP, July 2016 - October 2016 U.S. Census Bureau, 2016GNIS, 1980 - 2019 Names.... Hydrography..... ..National Hydrography Dataset, 1899 - 2019 Contours...... Boundaries..... Public Land Survey System..... Wetlands.....FWS NatioBLM, 2018 Wetlands Inventory 2005 National



ROAD CLASSIFICATION Local Connector Local Road 4WD US Route State Route

