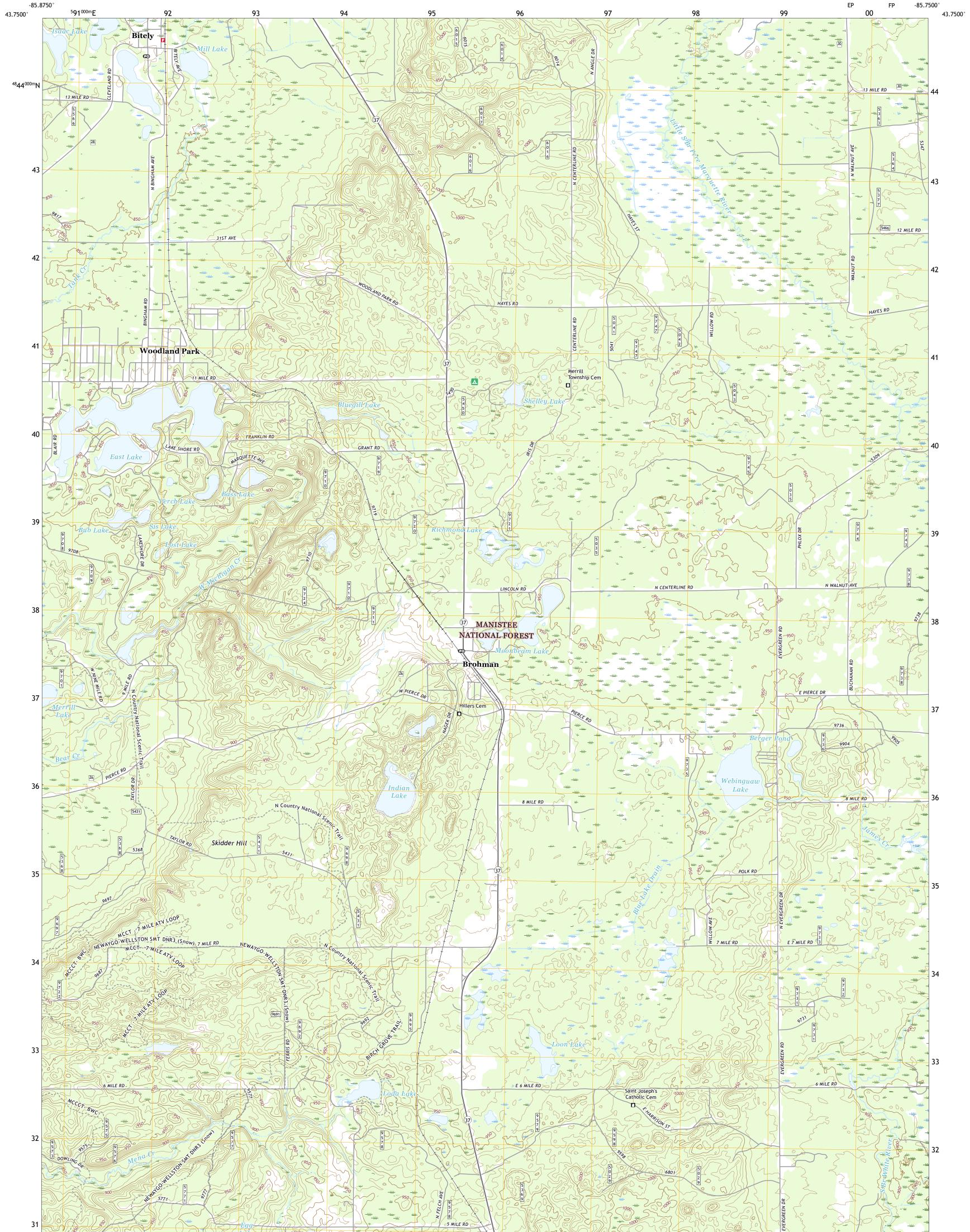


## The National Map US Topo

ULST SEPACE

WOODLAND PARK QUADRANGLE MICHIGAN - NEWAYGO COUNTY 7.5-MINUTE SERIES






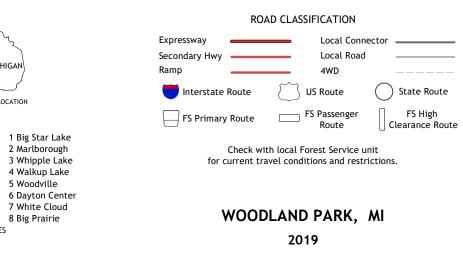
Produced by the United States Geological Survey North American Datum of 1983 (NAD83) World Geodetic System of 1984 (WGS84). Projection and 1 000-meter grid:Universal Transverse Mercator, Zone 16T This map is not a legal document. Boundaries may be generalized for this map scale. Private lands within government reservations may not be shown. Obtain permission before entering private lands.

.....NAIP, July 2016 - October 2016 Imagery..... Roads.....  MN

EP

5°45′ 102 MILS





5 Woodville

8 Big Prairie

## NSN. 7 6 4 3 0 1 6 3 7 1 9 0 2 NGA REF NO. US GSX24 K 4 9 7 7 4