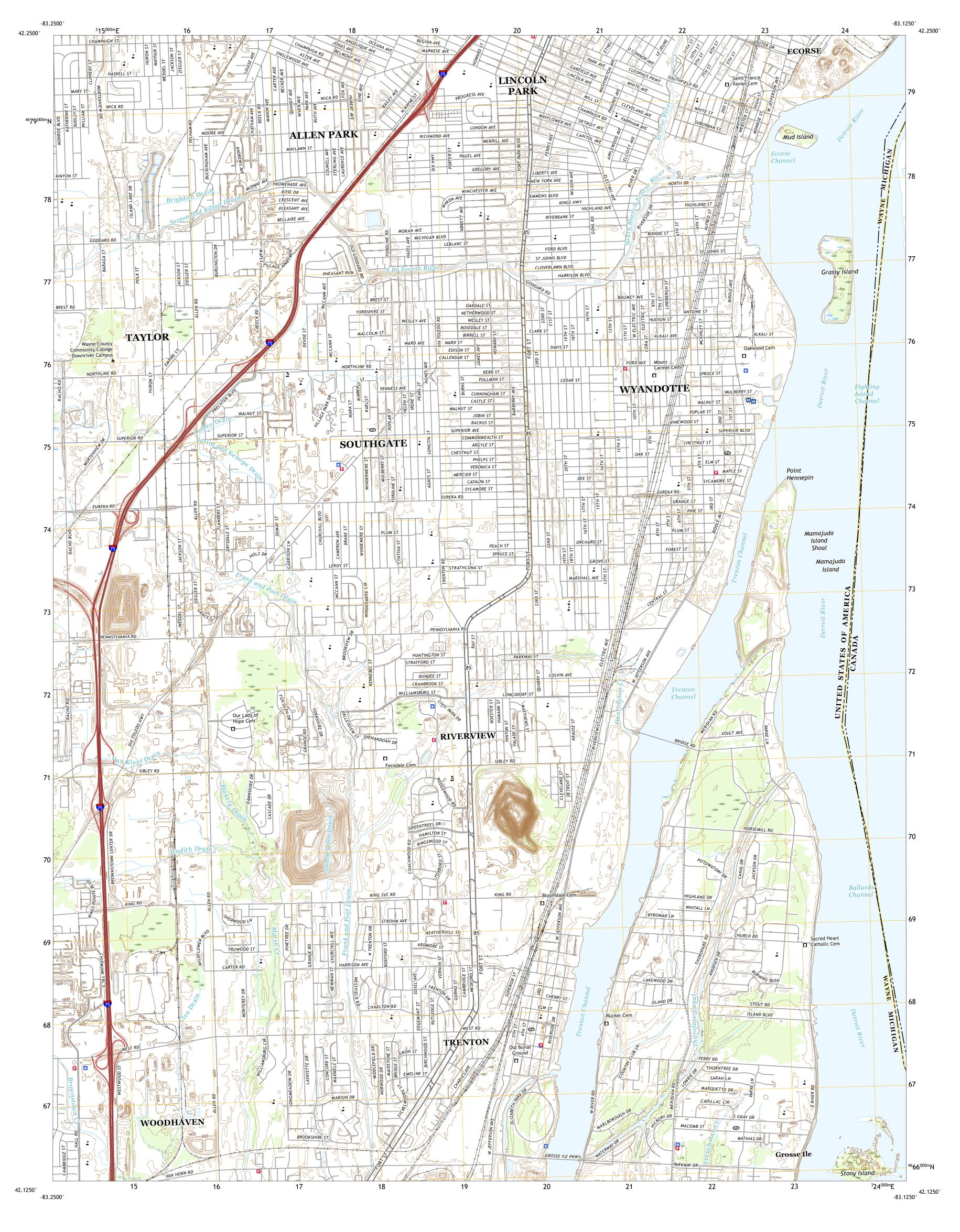
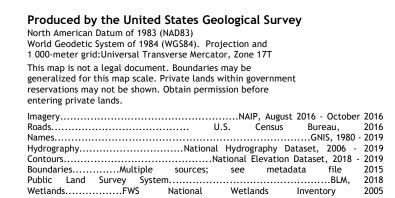

7.5-MINUTE SERIES

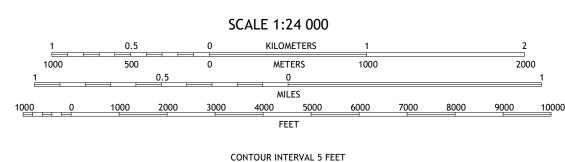






LG

Grid Zone Designat

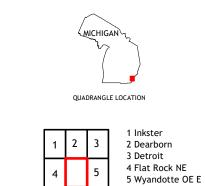


NORTH AMERICAN VERTICAL DATUM OF 1988

This map was produced to conform with the

National Geospatial Program US Topo Product Standard, 2011.

A metadata file associated with this product is draft version 0.6.18



ADJOINING QUADRANGLES

6 Flat Rock

7 Rockwood

8 Rockwood OE E

