
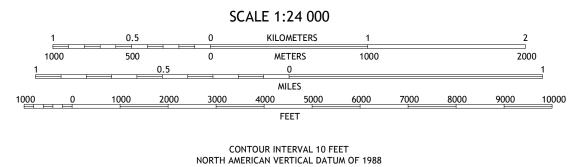


46.2500°

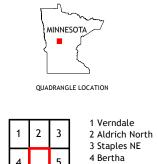
-95.0000°



Grid Zone Designation



This map was produced to conform with the National Geospatial Program US Topo Product Standard, 2011. A metadata file associated with this product is draft version 0.6.18





-94.8750° 46.2500°