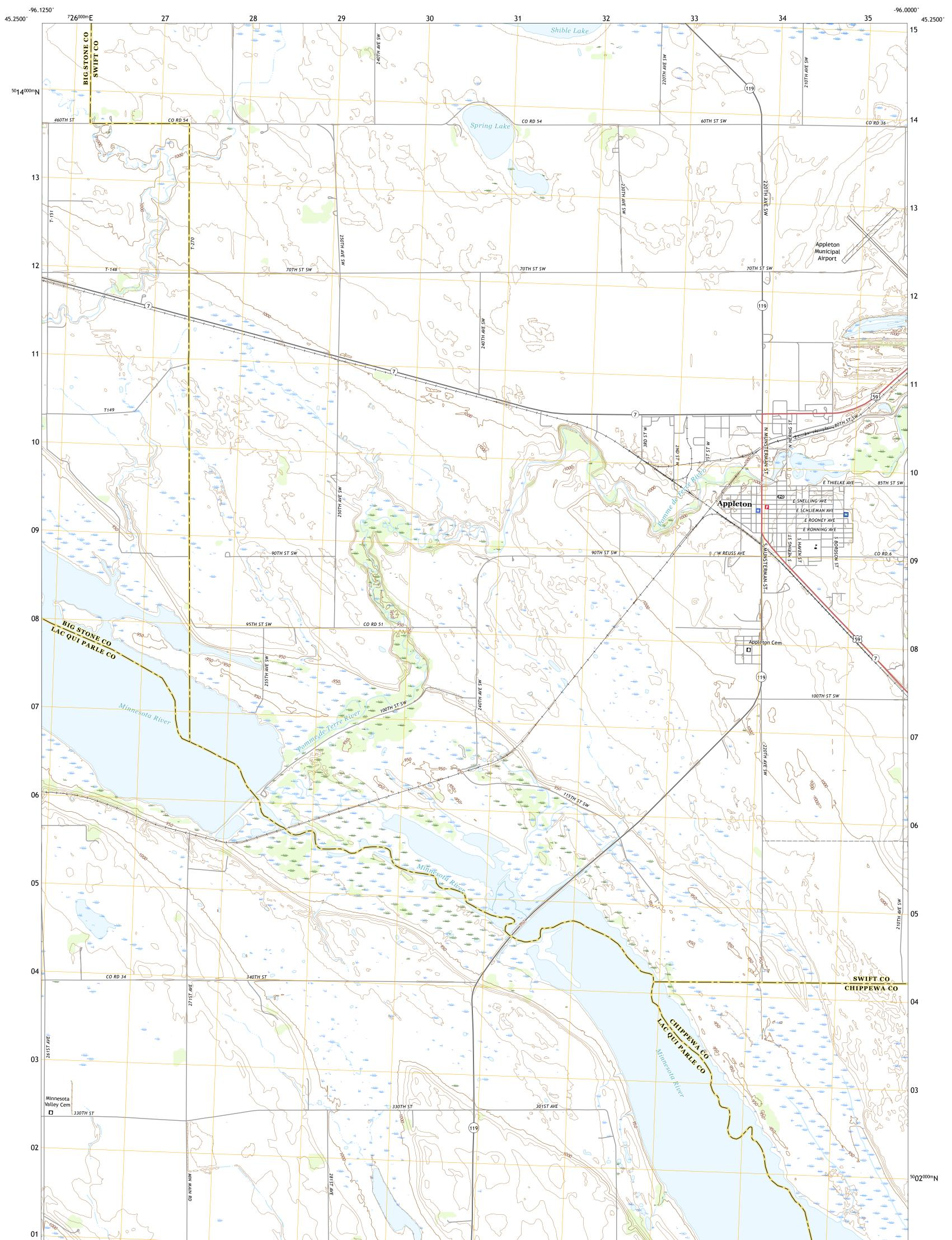
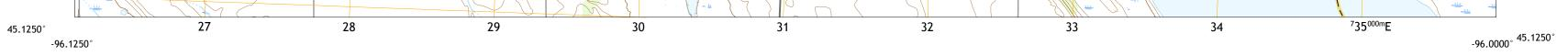




APPLETON QUADRANGLE MINNESOTA 7.5-MINUTE SERIES





Produced by the United States Geological Survey North American Datum of 1983 (NAD83) World Geodetic System of 1984 (WGS84). Projection and 1 000-meter grid:Universal Transverse Mercator, Zone 14T This map is not a legal document. Boundaries may be generalized for this map scale. Private lands within government reservations may not be shown. Obtain permission before entering private lands.

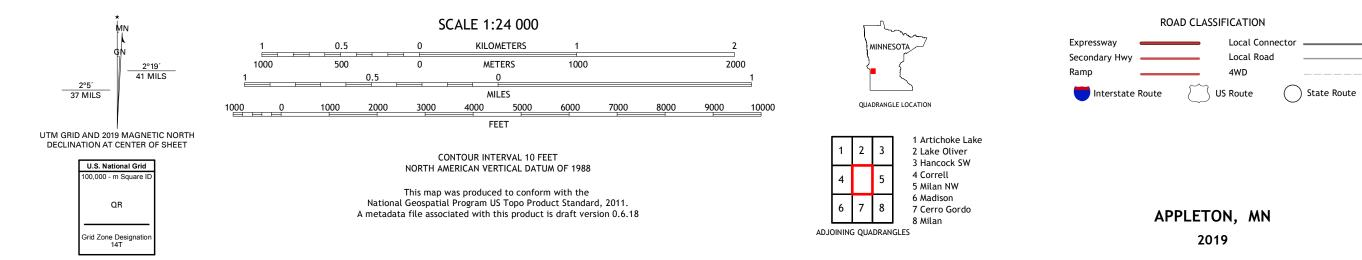
Imagery.... Roads..... Names.....NAIP, July 2017 - November 2017 U.S. Census Bureau, 2016GNIS, 1980 - 2019

 National
 Hydrography
 Dataset, 2002 - 2018

 Contours
 National
 Elevation
 Dataset, 2013 - 2016

 Boundaries
 Multiple
 sources; see
 metadata
 file
 2017 - 2018

 Public
 Land
 Survey
 System
 BLM, 2017
 Wetlands
 Inventory
 2011



NSN. 7643016371955 NGA REF NO. US GS X 24 K 1 2 7 9
