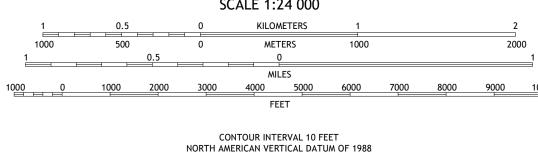
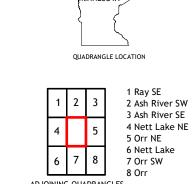


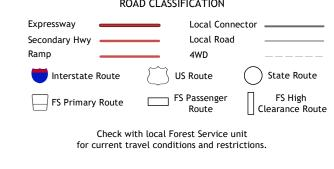
Grid Zone Designatio 15U



This map was produced to conform with the National Geospatial Program US Topo Product Standard.



ADJOINING QUADRANGLES



ASH LAKE, MN

2022