
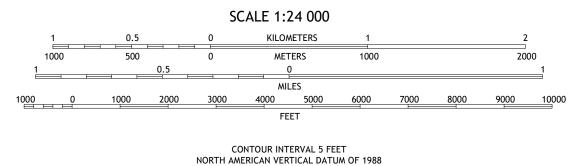


National

Wetlands

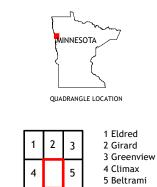


Grid Zone Designati 14T



This map was produced to conform with the

National Geospatial Program US Topo Product Standard.



ADJOINING QUADRANGLES

6 Shelly

7 Ada NW

8 Lockhart

