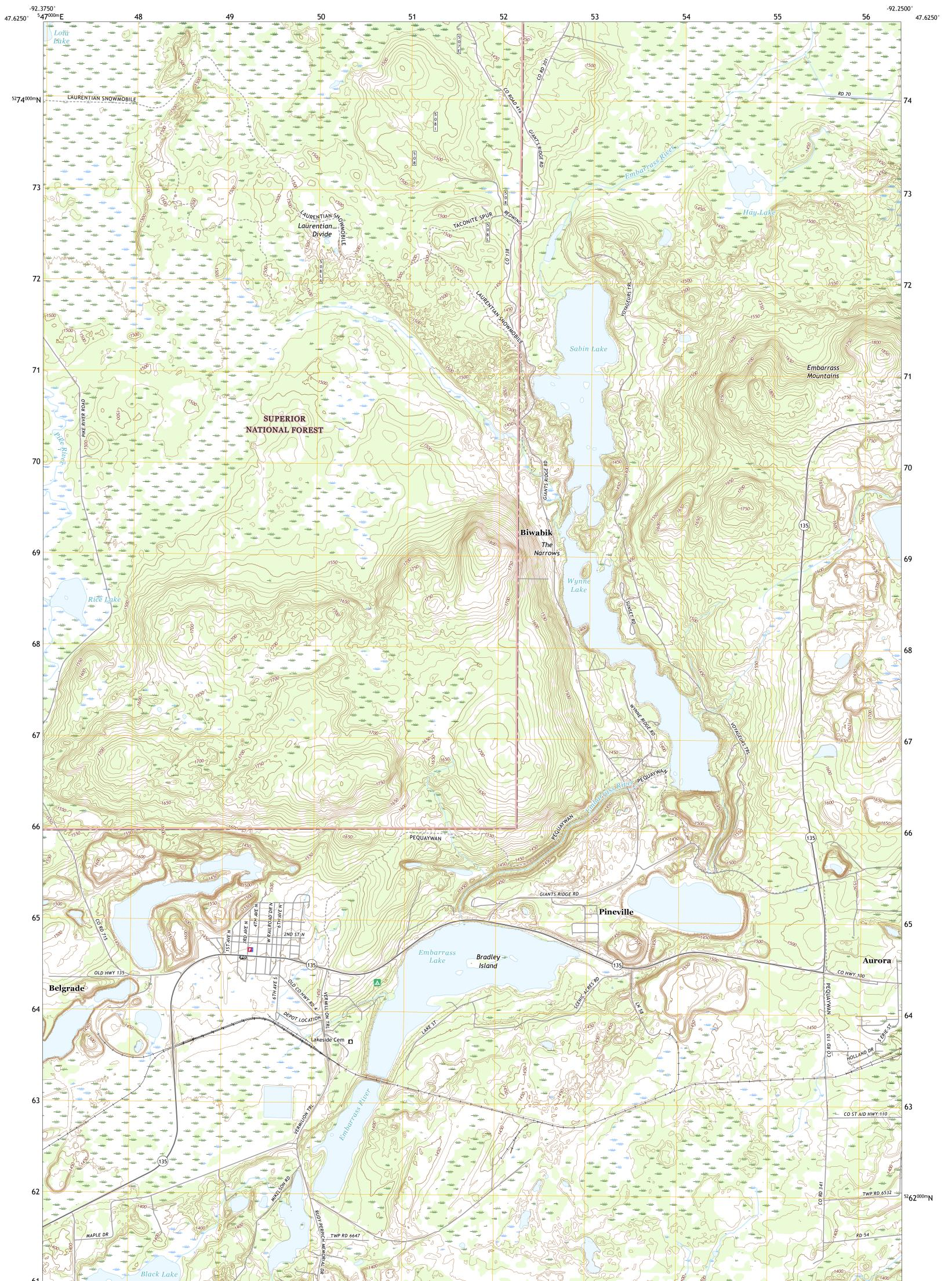




USEST SEPARCE USEST SEPARCE

BIWABIK QUADRANGLE MINNESOTA - SAINT LOUIS COUNTY 7.5-MINUTE SERIES



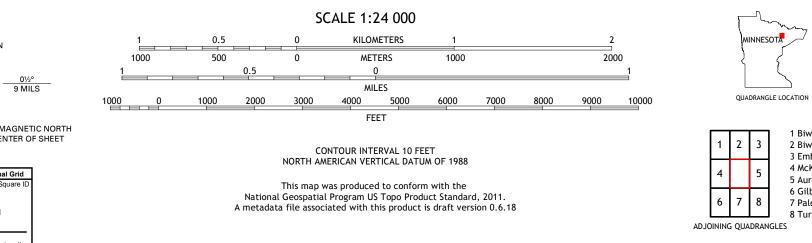


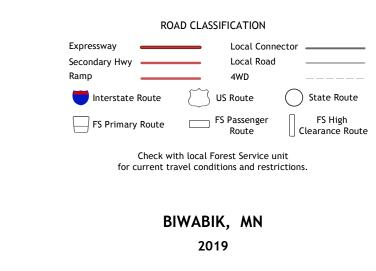
Produced by the United States Geological Survey North American Datum of 1983 (NAD83) World Geodetic System of 1984 (WGS84). Projection and 1 000-meter grid:Universal Transverse Mercator, Zone 15T This map is not a legal document. Boundaries may be generalized for this map scale. Private lands within government reservations may not be shown. Obtain permission before entering private lands.

.....NAIP, September 2017 - November 2017 Imagery... Roads..... UTM GRID AND 2019 MAGNETIC NORTH DECLINATION AT CENTER OF SHEET U.S. National Grid 100,000 - m Square ID WN Grid Zone Designati 15T

MN

1°1′ 18 MILS





1 Biwabik NW

2 Biwabik NE

3 Embarrass 4 McKinley

8 Turpela Lake

5 Aurora

6 Gilbert 7 Palo

